



Baradine Memorial Hall

### Warrumbungle Shire Community Based Heritage Study

### 2018

### **Volume 3: Heritage Inventory Sheets**

Part 4 – M to O

Prepared by:



#### Item name: Martin's House

Location:	Birrewa Street Cobbora 2843		Warrumbungle
Address:	Birrewa Street		Planning: Northern
Suburb/nearest town:	Cobbora 2843		
~	Warrumbungle NSW		Parish: Cobborah County: Lincoln
Other/former names:			
Area/group/complex:			Group ID:
Aboriginal area:	Wiradjuri		
Curtilage/boundary:			
Item type:	Built	Group: Farming and Grazing	Category: Stockman's Hut
Owner:			
Admin codes:		Code 2:	Code 3:
Current use:	Abondoned settler's house		
Former uses:	Settler's House		
Assessed significance:	Local	Endorsed s	ignificance:
	Martin, the mother and grandm	or a very significant early settler family. I other of many in the district, and who was is now almost a ruin, but demonstrates the	a pioneer when she came to the

SHI number 1390179 Study number Heritage Day 8

#### Item name: Martin's House

Location: Birrewa Street Cobbora 2843 Warrumbungle

Historical notes Cobbora has often been referred to as 'Martin Town' because of the number of people there bearing the Martin of provenance: name. When Mrs (Mary) Robert Cooper Martin died on the 7th September 1913, aged 84 years, she left 41 grandchildren and 42 great grandchildren to mourn the loss of one courageous pioneer in the Cobborah district. She was a native of Richmond and moved to Cobbora in about 1849 when she was 20 years of age.

> The Rouse brothers, John, Richard and Edwin were probably grazing stock in the Cobbora district in the early 1820's. They had taken up Guntawang Run on the Cudgegong near Gulgong and the Mundooran run on the Castlereagh near Mendooran. The first person interested in acquiring land at Cobbora was Robert Martin who chose 1,280 acres at Cobrow (Cobbora) on the southern side of the Talbragar River. Richard Rouse later procured 640 acres on the western boundary of Martin's selection. The first map that used the name 'Cobborah' was prepared by Assistant Surveyor Lewis in 1832, when he surveyed the Talbragar River from Merutherer (Merotherie) to Cobborah. The word 'Cobborah', on the map, is close to the Talbragar, near where Martin had his homestead and 'Martin's Inn' was later constructed.

Robert Martin Snr (1768-1846)

Robert Martin Snr was born in the north of England in 1768. He was a tailor and prior to coming free to the Colony in 1804 on the 'Experiment', lived at 46 York Street, Westminster. He came out with his first wife Mary (nee Cooper), and their children, Martha (15 years), Robert Jnr (5 years) and Caroline (1 year).

Robert Snr did not stay long at his trade and by 1809 had a land grant at Green Hills. He could not read or write but had a 'canny' ability to expand his land empire. Mary Martin died in 1828 and in 1842 he married spinster Margaret Henderson in Richmond. They had one child, Johanna Henderson Martin, born in 1846.

Robert Martin Jnr married Mary Elizabeth Merrick (1795-1855) at Richmond in 1822. She was the daughter of Edward Merrick, who came to the Colony in the 'Surprize' in 1790 and was one of the first blacksmiths in Australia and the first police constable at Richmond where a street is named after him. Their children were Robert Cooper (1822-1884), Caroline (1824-1878), Martha (1826-1901), John Harden (1829-1881), William Martin (1832-1871), Henry Martin (1834-1835). Robert Martin Jnr remarried in 1861 at Richmond to Mary Oliver Peny (1812-1873). He died on 11th September 1872, aged 75 years and is also buried at St. Peter's, Richmond.

#### Robert Cooper Martin (1822-1884)

Robert Cooper, son of Robert Jnr was the member of the family most connected with Cobbora. He married Martha Price (1829-1913) at Windsor when he was 25 years of age. Their children were Henry Cooper (1848-1933, born Cobbora), Robert William (1850-1931, died at Mendooran), Mary Elizabeth (1851-1852, born Cobbora), Mary (1852-1923, died Tallawang), Edward John (1854-1954, born Gulgong), Caroline Ann (1856-1945, born Cobbora) and Thomas (1856-1887, born Cobbora).

Robert Cooper Martin died on 17th October 1884, aged 62 years: he fell from a horse with his foot caught in the stirrup. His widow passed away on 7th September 1913, aged 84 years. Both are buried in the Cobbora cemetery.

Themes:	<b>National theme</b> 9. Phases of Life		State theme Persons	Local theme
	8. Culture		Domestic life	
	4. Settlement		Accommodation	
Designer:				
Builder:				
Year started:	1860	Year completed:		Circa: Yes

Circa: Yes

SHI number 1390179 Study number Heritage Day 8

Item name:	Martin's House	
Location:	Birrewa Street Cobbora 2843	Warrumbungle
Physical description:	A small early settler's house with hipped corrugated iron roof and skillion to the rear and from Constructed in vertical timber Board and batten, the timbers are exceedingly dry and many ba displaced leaving only the slabs. The front verandah wall is lined in horizontal timber planks. was once 'papered' against the weather. Two sheet metal chimneys sit at the side.	ttens are now
Physical condition level:		
Physical condition: Archaeological potential level:		
Archaeological potential Detail: Modification dates:		
	<ul> <li>Continue to maintain</li> <li>The curtilage or setting of this building shall be taken as being the title of the Lot of land that</li> </ul>	it stands on.
Management:	Management category Management name	
Further comments:		
Criteria a): [Historical significance]	Martin's House is a important as a rare surviving structure from the settlement of Cobbora, firs 1830s and which prospered as an important staging post junction.	st settled in the
	Martin's House has direct association with the Martin family, after whom Cobbora was often re 'Martin Town' in its early period.	eferred to as
Criteria c): [Aesthetic/ Technical significance]		
Criteria d): [Social/Cultural significance]		
Criteria e): [Research significance]	Martin's House is able to demonstrate the construction methods of mid Nineteenth Century pic	oneer's cottages.
Criteria f): [Rarity]	Martin's House is rare in the area as a relatively intact mid Nineteenth Century pioneer's cotta	ge.
Criteria g): [Representative]		

SHI number 1390179 Study number Heritage Day 8

#### Item name: Martin's House

Location: Birrewa Street Cobbora 2843

Warrumbungle

#### Intactness/Integrity:

References:	Author Roy Cameron		Title Around the Black St	ump		<b>Year</b> 1992
Studies:	AuthorTitleHickson & CameronCoolah Shire Community Based Heritage StudyPeter DugganWarrumbungle Shire Community Based Heritage Study		Number Heritage Day 8 dy	Year 3 2004 2018		
Parcels:	Parcel code	Lot numbe 4	r Section number 17	Plan code	<b>Plan number</b> 758256	
Latitude: Location validity:	-32.058275			Longitude: Spatial accuracy:	149.254155	
Map name:				Map scale:		
AMG zone:			Easting:		Northing:	
Listing:	Name		<b>Title</b> Heritage study		Number	<b>ListingDate</b> 08/09/2005
Data entry:	Data first entered:	30/11/2004	Data updated:	24/10/2018	Status	: Completed

SHI number 1390179 Study number Heritage Day 8

Page 5 of 8

#### Item name: Martin's House

Location: Birrewa Street Cobbora 2843

Warrumbungle

#### Image:



Caption:	Martin's House - front view
Copy right:	B.J. Hickson
Image by:	B.J. Hickson
Image date:	16/11/2004
Image number:	
Image url:	http://www.environment.nsw.gov.au/maritimeheritageapp/resources/Heritage/shi/139/139 0179b1.jpg
Thumbnail url:	http://www.environment.nsw.gov.au/maritimeheritageapp/resources/Heritage/shi/139/t_13 90179b1.jpg

#### Image:



Caption: Martin's House- rear view Copy right: B.J. Hickson Image by: B.J. Hickson Image date: 16/11/2004

Image number:

SHI number 1390179 Study number Heritage Day 8

#### Item name: Martin's House

Location: Birrewa Street Cobbora 2843

Warrumbungle

Image url:	http://www.environment.nsw.gov.au/maritimeheritageapp/resources/Heritage/shi/139/139
Thumbnail url:	0179b2.jpg http://www.environment.nsw.gov.au/maritimeheritageapp/resources/Heritage/shi/139/t_13 90179b2.jpg

### Image:



Martin's House- internal view of timber lining.
B.J. Hickson
B.J. Hickson
16/11/2004
http://www.environment.nsw.gov.au/maritimeheritageapp/resources/Heritage/shi/139/139
0179b3.jpg
http://www.environment.nsw.gov.au/maritimeheritageapp/resources/Heritage/shi/139/t_13
90179b3.jpg

SHI number 1390179 Study number Heritage Day 8

#### Item name: Martin's House

Location: Birrewa Street Cobbora 2843 Warrumbungle



Caption:	Martin's House
Copy right:	Warrumbungle Shire Council
Image by:	Peter Duggan
Image date:	08/12/2017
Image number:	
Image url:	http://www.environment.nsw.gov.au/maritimeheritageapp/resources/Heritage/shi/WebAP
	P/345cd85d50f82b04f61872379952e5c9afc.JPG
Thumbnail url:	http://www.environment.nsw.gov.au/maritimeheritageapp/resources/Heritage/shi/WebAP

9afc.JPG ritimeheritageapp/resources/Heritage/shi/WebAP P/Thumb\_test345cd85d50f82b04f61872379952e5c9afc.JPG

SHI number 1390179 Study number Heritage Day 8

#### Item name: Martin's House

Location: Birrewa Street Cobbora 2843

Warrumbungle



Caption:	Martin's House, north elevation
Copy right:	Warrumbungle Shire Council
Image by:	Peter Duggan
Image date:	08/12/2017
Image number:	
Image url:	http://www.environment.nsw.gov.au/m

http://www.environment.nsw.gov.au/maritimeheritageapp/resources/Heritage/shi/WebAP P/3453d85f4d370ea47a08ace327ee8402aee.JPG

Thumbnail url: http://www.environment.nsw.gov.au/maritimeheritageapp/resources/Heritage/shi/WebAP P/Thumb\_test3453d85f4d370ea47a08ace327ee8402aee.JPG

SHI number 1391180 Study number

Warrumbungle

### Item name: McDonagh Merchant Store

Location: 36-38 John Street Coonabarabran 2357

Address:	36-38 John Street		Planning: Northern
uburb/nearest town:	Coonabarabran 2357		
Local govt area: State:			Parish: Coonabarabran County: Gowen
Other/former names:	Prezzies and Chalkies		
Area/group/complex:			Group ID:
Aboriginal area:	Gamilaroi		
Curtilage/boundary:			
Item type:	Built	Group: Retail and Wholesale	Category: Department Store
Owner:			
Admin codes:		Code 2:	Code 3:
Current use:	Retail		
Former uses:	Retail		
ssessed significance:	Local	Endors	ed significance:
significance:	Coonabarabran. The store is create a 'modern' face for re a large vitrolite name board		rend to upgrade existing buildings to a rare intact Art Deco shopfront, featuring
	technical/research significat level of local social signific It appears that the McDonag of the current owner of the is topped with a Federation	ance. gh Coonabarabran Ltd store was construct	veness and integrity. It also has a moderate ed in 1911. A photograph in the possession 930s. The façade visible in this photograph
		verandah. The upper storey of this veran- by roll-down canvas blinds.	
	timber railing and is shaded The store appears to have be	verandah. The upper storey of this veran	dah features a Federation Filigree style ring on its southern side in the late 1920s.
	timber railing and is shaded The store appears to have be At this time the façade was parallel line detailing. At its meeting of 3 Decemb McDonagh Bros. who had r	e verandah. The upper storey of this veran- by roll-down canvas blinds. een extended with the addition of a new w modified by the addition of a new cement er 1937 Coonabarabran Shire Council cor totified their intention to erect business pr n intended to construct these premises usi	dah features a Federation Filigree style ring on its southern side in the late 1920s. -rendered façade with Art Deco style usidered a matter of urgency raised by emises on Timor Lane 'at the rear of their
	timber railing and is shaded The store appears to have be At this time the façade was parallel line detailing. At its meeting of 3 Decemb McDonagh Bros. who had r present main store'. The firm inform the company that it w to the Coonabarabran Ur	e verandah. The upper storey of this veran- by roll-down canvas blinds. een extended with the addition of a new w modified by the addition of a new cement er 1937 Coonabarabran Shire Council con otified their intention to erect business pr n intended to construct these premises usi would not object:	dah features a Federation Filigree style ring on its southern side in the late 1920s. -rendered façade with Art Deco style asidered a matter of urgency raised by emises on Timor Lane 'at the rear of their ng galvanised iron. Council resolved to to build upon the alignment of the lane but
	timber railing and is shaded The store appears to have be At this time the façade was parallel line detailing. At its meeting of 3 Decemb McDonagh Bros. who had r present main store'. The firm inform the company that it w to the Coonabarabran Ur that the proposed building m 1937)	e verandah. The upper storey of this veran by roll-down canvas blinds. een extended with the addition of a new w modified by the addition of a new cement er 1937 Coonabarabran Shire Council cor totified their intention to erect business pr n intended to construct these premises usi would not object: ban Committee approving of the proposal nust have a concrete floor and a fabric stee storage facility by the store. A motor gara	dah features a Federation Filigree style ring on its southern side in the late 1920s. -rendered façade with Art Deco style usidered a matter of urgency raised by emises on Timor Lane 'at the rear of their ng galvanised iron. Council resolved to to build upon the alignment of the lane but el frame. (Coonabarabran Shire Council

Location:       36-38 John Street Coonabarabran 2357         Themes:       National theme 3. Economy 4. Sectonomy 4. Settlement       State theme Commerce Towns, suburbs and villages         Designer:       Unknown       Towns, suburbs and villages         Builder:       Unknown       Star started:         Year started:       1911       Year completed:       1937         Physical description:       The McDonagh Coonabarabran Ltd store appears to have built in three stages:	d awning featuring
3. EconomyCommerce4. SettlementTowns, suburbs and villagesDesigner:UnknownBuilder:UnknownYear started:1911Year completed:1937	<b>Circa:</b> No onstructed in face brick laid d awning featuring
Designer: Unknown      Builder: Unknown      Year started: 1911      Year completed: 1937	onstructed in face brick laid d awning featuring
Builder: UnknownYear started:1911Year completed:1937	onstructed in face brick laid d awning featuring
Year started: 1911 Year completed: 1937	onstructed in face brick laid d awning featuring
-	onstructed in face brick laid d awning featuring
Physical description: The McDonagh Coonabarabran Ltd store appears to have built in three stages:	d awning featuring
	d awning featuring
A retail establishment with residence above constructed in 1911. This building was constructed in colonial bond and features a two-storey verandah.	
An attached single storey retail space constructed in the late 1920s with a cantilevered geometric Art Deco pressed metal lining. The interior features a large lantern skyligh sheets and battens.	
Art Deco detailed cement-rendered façade featuring a banded line motif. This façade weathered cement, a treatment common on mid 20th century buildings. The southern painted.	
To the rear lies a storage facility constructed in corrugated galvanised iron, added in 1 Physical condition level:	1937.
Physical condition: The building is well maintained and is in very good condition. Archaeological potential level:	
Archaeological potential Detail:         Modification dates:       Extension of original building – circa late 1920s. Modification of façade to include Art Deco detailing – circa late 1920s. Modification of verandah with addition of board and batten valance and Art Deco lea Construction of corrugated iron clad extensions to rear – 1937 Separation of store into two retail spaces – circa 1980s	dlights – circa late 1920s.
Painting of southern end of façade – circa 1990s <b>Recommended</b> The building should be managed in a way that ensures its ongoing structural and aesthe <b>management:</b> The ongoing management of the building should focus on maintenance of the existing weatherproof and free of destructive pests. Replacement of building fabric, if required, undertaken with elements of matching materials and profiles.	fabric to ensure that it is
Management: Management category Management name	
Further comments:	
<ul><li>Criteria a): The former McDonagh Coonabarabran Ltd store is a strong physical expression of the prosperity and growth of Coonabarabran. The building is also an expression of change significance Coonabarabran. It has a high level of local historical significance.</li></ul>	
<ul> <li>Criteria b): The building has direct associations with the McDonagh department store that traded of [Historical 20th century. It has a high level of local historical association significance.</li> <li>association</li> <li>significance]</li> </ul>	on the site for most of the

SHI number 1391180 Study number

Warrumbungle

### Item name: McDonagh Merchant Store

Location: 36	-38 Joh	n Street	Coonabarabran	2357
--------------	---------	----------	---------------	------

[Aesthetic/ Technical	The store is an interesting example of the Inter-War trend to upgrade existing buildings to create a 'modern' face for retail businesses. The building also retains a rare intact Art Deco shopfront, featuring a large vitrolite name board. It has a strong presence in the John Street streetscape and is considered to have a high level of local aesthetic significance.					
Criteria d): [Social/Cultural significance]	As an expression moderate level of		al development of Coonab ficance.	arabran in the mid 2	0th century the store	e has a
Criteria e): [Research significance]			of a building originally considered to have a high lo			
Criteria f): [Rarity]	The building is considered to have a high local level of rarity.					
Criteria g): [Representative]			resentative of the locally of the locally of the local of		ores which once ope	erated in
Intactness/Integrity:	The former McDor	nagh store has a l	nigh level of integrity.			
References:	<b>Author</b> Coonabarabran Sh	ire Council	<b>Title</b> Minutes of Special M	feeting 3 December	1937	<b>Year</b> 1937
Studies:	<b>Author</b> Ray Christison Peter Duggan		arabran Shire (former) He bungle Shire Community		<b>Number</b> dy	<b>Year</b> 2006 2018
Parcels:	Parcel code	Lot number 1 and 2	Section number	<b>Plan code</b> DP	<b>Plan number</b> 503780	
Latitude:	-31.274562			Longitude:	149.277565	
Location validity:				Spatial accuracy:		
Map name:				Map scale:		
AMG zone:			Easting:		Northing:	
Listing:	Name		<b>Title</b> Heritage study		Number	ListingDate
Data entry:	Data first entered:	13/09/2007	Data updated:	24/10/2018	State	us: Completed

SHI number 1391180 Study number

#### Item name: McDonagh Merchant Store

Location: 36-38 John Street Coonabarabran 2357

Warrumbungle

#### Image:



<b>Caption:</b>	McDonagh Merchant Store, view looking north west
Copy right:	Warrumbungle Shire Council
Image by:	Peter Duggan
Image date:	20/11/2017
age number:	
Image url	http://www.environment.nsw.gov.au/maritimeheritagean

 Image url:
 http://www.environment.nsw.gov.au/maritimeheritageapp/resources/Heritage/shi/WebAP

 P/345d97f2d809ab14ac192ec5726cc2ec7d2.JPG

 Thumbnail url:
 http://www.environment.nsw.gov.au/maritimeheritageapp/resources/Heritage/shi/WebAP

 P/Thumb\_test345d97f2d809ab14ac192ec5726cc2ec7d2.JPG

Image:

Im

SHI number 1391180 Study number

### Item name: McDonagh Merchant Store

Location: 36-38 John Street Coonabarabran 2357

Warrumbungle



Caption:	Pressed metal Art Deco detailing of the awning to the 1920s retail extension, c.2005
Copy right:	Warrumbungle Shire Council
Image by:	Ray Christison
Image date:	
Image number:	
Image url:	http://www.environment.nsw.gov.au/maritimeheritageapp/resources/Heritage/shi/139/139 1180b12.JPG
Thumbnail url:	http://www.environment.nsw.gov.au/maritimeheritageapp/resources/Heritage/shi/139/t_13 91180b12.JPG
T	

SHI number 1391180 Study number

### Item name: McDonagh Merchant Store

Location: 36-38 John Street Coonabarabran 2357

Warrumbungle



Caption:	McDonagh Merchant Store, corrugated iron clad additions at the rear, c.2005
Copy right:	Warrumbungle Shire Council
Image by:	Ray Christison
Image date:	
Image number:	
Image url:	http://www.environment.nsw.gov.au/maritimeheritageapp/resources/Heritage/shi/139/139 1180b8.JPG
Thumbnail url:	http://www.environment.nsw.gov.au/maritimeheritageapp/resources/Heritage/shi/139/t_13 91180b8.JPG

SHI number 1391180 Study number

### Item name: McDonagh Merchant Store

Location: 36-38 John Street Coonabarabran 2357

Warrumbungle



Caption:	The former McDonagh Coonabarabran Ltd store, looking west, c.2005
Copy right:	Warrumbungle Shire Council
Image by:	Ray Christison
Image date:	
Image number:	
Image url:	http://www.environment.nsw.gov.au/maritimeheritageapp/resources/Heritage/shi/139/139 1180b1.JPG
Thumbnail url:	http://www.environment.nsw.gov.au/maritimeheritageapp/resources/Heritage/shi/139/t_13 91180b1.JPG
Imaga	

SHI number 1391180 Study number

### Item name: McDonagh Merchant Store

Location: 36-38 John Street Coonabarabran 2357

Warrumbungle



Caption:	McDonagh Merchant Store, east elevation of 1920s extension, c.2005
Copy right:	Warrumbungle Shire Council
Image by:	Ray Christison
Image date:	
Image number:	
Image url:	http://www.environment.nsw.gov.au/maritimeheritageapp/resources/Heritage/shi/139/139 1180b5.JPG
Thumbnail url:	http://www.environment.nsw.gov.au/maritimeheritageapp/resources/Heritage/shi/139/t_13 91180b5.JPG
I	

SHI number 1391180 Study number

### Item name: McDonagh Merchant Store

Location: 36-38 John Street Coonabarabran 2357

Warrumbungle



Caption:	Underside of the verandah of the original McDonagh store, c.2005
Copy right:	Warrumbungle Shire Council
Image by:	Ray Christison
Image date:	
Image number:	
Image url:	http://www.environment.nsw.gov.au/maritimeheritageapp/resources/Heritage/shi/139/139 1180b13.JPG
Thumbnail url:	http://www.environment.nsw.gov.au/maritimeheritageapp/resources/Heritage/shi/139/t_13 91180b13.JPG

SHI number 1391180 Study number

### Item name: McDonagh Merchant Store

Location: 36-38 John Street Coonabarabran 2357

Warrumbungle



Caption:	McDonagh Merchant Store, northern end of verandah, c.2005
Copy right:	Warrumbungle Shire Council
Image by:	Ray Christison
Image date:	
Image number:	
Image url:	http://www.environment.nsw.gov.au/maritimeheritageapp/resources/Heritage/shi/139/139 1180b9.JPG
Thumbnail url:	http://www.environment.nsw.gov.au/maritimeheritageapp/resources/Heritage/shi/139/t_13 91180b9.JPG
Image:	

 Date:
 24/10/2018
 Full report
 Page 10 of 16


 This report was produced using the State Heritage Inventory application provided by the Heritage Division, Office of Environment and Heritage
 Page 10 of 16

SHI number 1391180 Study number

### Item name: McDonagh Merchant Store

Location: 36-38 John Street Coonabarabran 2357

Warrumbungle



Lantern skylight of the 1920s addition, c.2005
Warrumbungle Shire Council
Ray Christison
http://www.environment.nsw.gov.au/maritimeheritageapp/resources/Heritage/shi/139/139 1180b11.JPG
http://www.environment.nsw.gov.au/maritimeheritageapp/resources/Heritage/shi/139/t_13 91180b11.JPG

SHI number 1391180 Study number

### Item name: McDonagh Merchant Store

Location: 36-38 John Street Coonabarabran 2357

Warrumbungle




Caption:	McDonagh Merchant Store, additions to the rear, view looking south east from Timor Lane, c.2005
Copy right:	Warrumbungle Shire Council
Image by:	Ray Christison
Image date:	
Image number:	
Image url:	http://www.environment.nsw.gov.au/maritimeheritageapp/resources/Heritage/shi/139/139 1180b7.JPG
Thumbnail url:	http://www.environment.nsw.gov.au/maritimeheritageapp/resources/Heritage/shi/139/t_13 91180b7.JPG
Image:	

SHI number 1391180 Study number

### Item name: McDonagh Merchant Store

Location: 36-38 John Street Coonabarabran 2357

Warrumbungle



Caption:	McDonagh Merchant Store, part of north elevation to Timor Lane, c.2005
Copy right:	Warrumbungle Shire Council
Image by:	Ray Christison
Image date:	
Image number:	
Image url:	http://www.environment.nsw.gov.au/maritimeheritageapp/resources/Heritage/shi/139/139 1180b10.JPG
Thumbnail url:	http://www.environment.nsw.gov.au/maritimeheritageapp/resources/Heritage/shi/139/t_13 91180b10.JPG
I	

SHI number 1391180 Study number

### Item name: McDonagh Merchant Store

Location: 36-38 John Street Coonabarabran 2357

Warrumbungle



Caption:	McDonagh's sign on the eastern façade showing the vitrolite glass display panel, c.2005
Copy right:	Warrumbungle Shire Council
Image by:	Ray Christison
Image date:	
Image number:	
Image url:	http://www.environment.nsw.gov.au/maritimeheritageapp/resources/Heritage/shi/139/139 1180b14.JPG
Thumbnail url:	http://www.environment.nsw.gov.au/maritimeheritageapp/resources/Heritage/shi/139/t_13 91180b14.JPG
T	

SHI number 1391180 Study number

### Item name: McDonagh Merchant Store

Location: 36-38 John Street Coonabarabran 2357

Warrumbungle




Caption:	The former McDonagh Coonabarabran Ltd store showing the Timor Lane side of the
	building, c.2005
Copy right:	Warrumbungle Shire Council
Image by:	Ray Christison
Image date:	
Image number:	
Image url:	http://www.environment.nsw.gov.au/maritimeheritageapp/resources/Heritage/shi/139/139 1180b2.JPG
Thumbnail url:	http://www.environment.nsw.gov.au/maritimeheritageapp/resources/Heritage/shi/139/t_13 91180b2.JPG
Image:	

SHI number 1391180 Study number

### Item name: McDonagh Merchant Store

Location: 36-38 John Street Coonabarabran 2357

Warrumbungle



McDonagh Merchant Store, east elevation of original building, c.2005
Warrumbungle Shire Council
Ray Christison
http://www.environment.nsw.gov.au/maritimeheritageapp/resources/Heritage/shi/139/139 1180b4.JPG
http://www.environment.nsw.gov.au/maritimeheritageapp/resources/Heritage/shi/139/t_13 91180b4.JPG

SHI number 1390189 Study number Heritage Day 9

Warrumbungle

### Item name: Mendooran CWA Hospital (former)

Location: 25 Abbott Street Mendooran 2842

				-
Address:	25 Abbott Street		Planning:	Northern
uburb/nearest town:	Mendooran 2842			
Local govt area: State:	-		Parish: County:	Mendooran Napier
Other/former names:				
rea/group/complex:			Group	DID:
Aboriginal area:	Wiradjuri			
Curtilage/boundary:				
Item type:	Built	Group: Health Services	Category: Hospi	ital
Owner:				
Admin codes:		Code 2:	Code 3:	
	private residence			
Former uses:				
ssessed significance:			Endorsed significance:	
Historical notes	When the Mendooran Branch objectives was to provide a ho	-	ciation was formed in 1926, one ct. Although there was a resider	
	that the CWA hospital was a r President Mrs. Matt Sawyer. T Shea who remained Matron un Mrs. Trevor Yeo. The local co	reality by 1932. It was opened of The cost of the building was 61 ntil 1950. The first birth was re buncil's historical archives cont	for 37 pounds. Such was the sup on the 16th of July of that year b 8 pounds. The building was leas corded in August, of Edna Stitt ains a photo taken in about 1935 as a baby that had recently been	y the CWA State sed to Sister Doroth who later became 5 of Matron Shea,
Additions including a theatre were made to the hospital in the early 1940s and dedicated to Lillian McCremmin, who passed way in the hospital in 1935, age 53 years. Dr. McCremmi Melbourne and left a husband, three daughters and a son. The mid 1950s saw the struggle to keep the hospital staffed and functioning. Difficulties we in obtaining qualified staff. Deputations met with representatives of the Hospital Commissi endeavour to have the hospital taken over as an annex of the Coonabarabran District Hospit small hospital had passed; and the Mendooran Hospital closed its doors in 1961. The buildit together with a block of land in the main street, purchased in 1948, as the proposed site for		was born in e being experienced n in a vain l, but the era of the g was sold in 1964		
	1946 and was the local doctor professional engineer. He was Proprietary Company from 18	when the hospital closed in 19 s the son of Guillaume Daniel E 898 to 1921. His mother was the	heodore Daniel Depratt who car 61. Prior to becoming a doctor h Depratt (1850-1937) Manager of e daughter of Julian Ashton, fou n, the polar explorer. His son be	ne was a Broken Hill nder of the Sydney
	of the Julian Ashton Art Scho	ol in Sydney - founded by his g		
Themes:	of the Julian Ashton Art Scho National theme	ol in Sydney - founded by his g State theme		
Themes:	of the Julian Ashton Art Scho	ol in Sydney - founded by his g	great grandfather.	

SHI number 1390189 Study number Heritage Day 9

Item name:	Mendooran CWA Hospital (former)	g
Location:	25 Abbott Street Mendooran 2842	Warrumbungle
Builder		
Year started:	<b>Year completed:</b> 1932	Circa: No
Physical description:	A Californian bungalow style building with wide spreading ga The gables are clad in fibre cement with painted vertical batter Windows are casements in pairs with three panes per sash. Do divided into eight panes. The verandah is supported on timber adapted to residential living, but original floor boards, fireplac are still intact.	n covers. The walls below are similarly lined. ors are generally pairs of French Doors, each leaf posts. Some internal walls have been removed and
Physical condition level:		
Physical condition: Archaeological potential level:	l	
Archaeological potential Detail: Modification dates:		n 1961. Became a residence in circa 1964.
	<ul><li>Continue to maintain building in good order.</li><li>The curtilage or setting of this building shall be taken as being</li></ul>	g the title of the Lot of land that it stands on.
Management:	Management category Managemen	t name
Further comments:		
Criteria a): [Historical significance]		
· · · · · · · · · · · · · · · · · · ·	The former CWA hospital has associations with the former nur Mendooran CWA who worked tirelessly in raising funds for its	
Criteria c): [Aesthetic/ Technical significance]	The building is an interesting example of a Californian Bungalduring the Interwar period.	ow style cottage hospital building constructed
Criteria d): [Social/Cultural significance]		
Criteria e): [Research significance]		
Criteria f): [Rarity]	The former CWA hospital has significance as a rare local exar local branch of the Country Womens Association to provide m	

SHI number 1390189 Study number Heritage Day 9

### Item name: Mendooran CWA Hospital (former)

Location: 25 Abbott Street Mendooran 2842

Warrumbungle

Criteria g): [Representative]

#### Intactness/Integrity:

References:	Author Roy Cameron and	Kathielyn Job	Title Around the Black Str	ump		<b>Year</b> 1992
Studies:	Author Hickson & Camer Peter Duggan		ire Community Based I angle Shire Community	0 5	<b>Number</b> Heritage Day 9 dy	<b>Year</b> 2004 2018
Parcels:	<b>Parcel code</b> LOT	<b>Lot number</b> 12	<b>Section number</b> 19	<b>Plan code</b> DP	<b>Plan number</b> 758668	
Latitude:	-31.822999			Longitude:	149.127879	
Location validity:				Spatial accuracy:		
Map name:				Map scale:		
AMG zone:			Easting:		Northing:	
Listing:	Name		<b>Fitle</b> Heritage study		Number	<b>ListingDate</b> 08/09/2005
Data entry:	Data first entered:	07/12/2004	Data updated:	24/10/2018	Status	: Completed

SHI number 1390189 Study number Heritage Day 9

### Item name: Mendooran CWA Hospital (former)

Location: 25 Abbott Street Mendooran 2842

Warrumbungle

#### Image:



Caption:	Mendooran CWA Hospital (former) front view.
Copy right:	B.J. Hickson
Image by:	B.J. Hickson
Image date:	30/11/2004
Image number:	
Image url:	http://www.environment.nsw.gov.au/maritimeheritageapp/resources/Heritage/shi/139/139 0189b1.jpg
Thumbnail url:	http://www.environment.nsw.gov.au/maritimeheritageapp/resources/Heritage/shi/139/t_13 90189b1.jpg

#### Image:



Caption: Mendooran CWA Hospital (former) - the former morgue. Copy right: B.J. Hickson

SHI number 1390189 Study number Heritage Day 9

Warrumbungle

### Item name: Mendooran CWA Hospital (former)

Location: 25 Abbott Street Mendooran 2842

Image by:	B.J. Hickson
Image date:	30/11/2004
Image number:	
Image url:	http://www.environment.nsw.gov.au/maritimeheritageapp/resources/Heritage/shi/139/139 0189b2.jpg
Thumbnail url:	http://www.environment.nsw.gov.au/maritimeheritageapp/resources/Heritage/shi/139/t_13 90189b2.jpg

Image:



Caption:	Mendooran CWA Hospital (former) - Original ceiling plaster work.
Copy right:	B.J. Hickson
Image by:	B.J. Hickson
Image date:	30/11/2004
Image number:	
Image url:	http://www.environment.nsw.gov.au/maritimeheritageapp/resources/Heritage/shi/139/139
Thumbnail url:	0189b3.jpg http://www.environment.nsw.gov.au/maritimeheritageapp/resources/Heritage/shi/139/t_13 90189b3.jpg

SHI number 1390189 Study number Heritage Day 9

### Item name: Mendooran CWA Hospital (former)

Location: 25 Abbott Street Mendooran 2842



Caption:	Mendooran CWA Hospital (former)- Fireplace
Copy right:	B.J. Hickson
Image by:	B.J. Hickson
Image date:	30/11/2004
Image number:	
Image url:	http://www.environment.nsw.gov.au/maritimeheritageapp/resources/Heritage/shi/139/139
	0189b4.jpg
Thumbnail url:	http://www.environment.nsw.gov.au/maritimeheritageapp/resources/Heritage/shi/139/t_13
	90189b4.jpg

Image:

Warrumbungle

SHI number 1390189 Study number Heritage Day 9

### Item name: Mendooran CWA Hospital (former)

Location: 25 Abbott Street Mendooran 2842

Warrumbungle



Caption:	Mendooran CWA Hospital (Former), view looking west
Copy right:	Warrumbungle Shire Council
Image by:	Peter Duggan
Image date:	20/11/2017
Image number:	
Image url:	http://www.environment.nsw.gov.au/maritimeheritageapp/resources/Heritage/shi/WebAP
	P/3455892e924337f4d099d9d795a622827fe.JPG

Thumbnail url: http://www.environment.nsw.gov.au/maritimeheritageapp/resources/Heritage/shi/WebAP P/Thumb\_test3455892e924337f4d099d9d795a622827fe.JPG

SHI number 1390131 Study number

### Item name: Mendooran General Cemetery

Location:	corner Mendooran Road and Denmire Road Mendooran 2842		Warrumbungle
Address:	corner Mendooran Road and Denmire Road		Planning: Northern
Suburb/nearest town:	Mendooran 2842		
Local govt area: State:			Parish: Richardson County: Lincoln
Other/former names:			
Area/group/complex:	<b>XX</b> 7' 1' '		Group ID:
Aboriginal area:	Wiradjuri		
Curtilage/boundary:	<b>T</b> 1		
Item type:	Landscape	Group: Cemeteries and Burial Sites	Category: Cemetery/Graveyard/Burial Ground
Owner:			
Admin codes:		Code 2:	Code 3:
	General Cemetery		
	General Cemetery		
Assessed significance:			significance:
Historical notes of provenance:	Mendooran General Cemetery is a very picturesque cemtery which has village and district significance being an important element of Mendooran. There is a range of monuments spanning more than a century of settlement and including well executed and substantial examples. The village's historical significance includes its importance as a place on the coaching routes of the district, and is well represented here for the late Victorian period. The grave of a man of considerable local imporance is also included here: Thomas Pericles Manusu With the rapid take up of runs on the Castlereagh River it was obvious that a settlement would eventually take place at Mendooran. Many squatters had drifted down the Castlereagh River looking for good pasture and among the early men who took up pasture licenses about Mendooran was Richard Rouse who was officially granted the Mundooran Run in 1837. Soon afterwards he was granted licenses for nearby Mangranby, Bourbeen and Breelong runs.		
	for Caigan Station in 1837. T 1847, R. Hassall's head pasto Mendooran. He also held Ber radius of Mendooran. At the request of the Governe Mendooran. Surveyor G. B. ' adopted for the streets were t on 22nd May, 1852 and the f late 19th Century and in 189	censes for Biamble, Yarragrin and others. A This Station is said to be stocked, like others oral station was situated on the Castlereagh I newa up-river and Mongrambil and Bandall or, the Surveyor General T. L. Mitchell arra White laid out sections 1, 2 and 3 comprisin hose of existing pastoral stations in the distr Tirst public auction of land took place on 9th 1 had a population of 185; then by 1921 the	s, before licenses were issued. Prior to River adjacent to the present site of la down-river, all within a few kilometres unged for the setting out of the town of ng 20 allotments in each. The names rict. Mendooran was gazetted as a town n February, 1853. The town grew in the population was 462. It remained about
Themes:	this size until well into the 20 to. The cemetery was dedicat <b>National theme</b> 9. Phases of Life	Oth century and it is from this period (1890s ted 16th January, 1880. <b>State theme</b> Birth and Death	Local theme
	9. Phases of Life	Persons	
Designer:			
Builder:			
Year started:	1880 Vear (	completed:	Circa: Yes

This report was produced using the State Heritage Inventory application provided by the Heritage Division, Office of Environment and Heritage

SHI number 1390131 Study number

Item name:	Mendooran General Cemetery	
Location:	corner Mendooran Road and Denmire Road Mendooran 2842	Warrumbungle
Physical description:	Quite a large cemetery in an open field beside the road to Dubbo. It has a specemetery mainly casuarinas, which are one of the dominant species in the area amongst the grasses. The entrance gates have a plaque devoting the gates by gate is a black polished marble obelisk memorial which says 'Erected by the all service personnel buried in this cemetery'. The history of Mendooran, being the oldest town on the Castleraegh River, cemetery. Many important names in the district are represented here such as Included amongst the headstones is that of Thomas Pericles Manusu, which died 10th August 1915.' The Manusu family was very significant in the device of the second seco	rea. Many wildflowers bloom y the RSL to soldiers. Just inside the e RSL to perpetuate the memory of is reflected in its substantial s Greenhalgh, Yeo and Monk. n reads 'born 1st October 1864 and yelopment of Mendooran. Some of the
	early gravestones reflect the towns original spelling Mundooran. Another in iron stele cast by the Etna foundry to Owen O'Brien who died in 1905.	nteresting and early memorial is a cast
Physical condition level:		
Physical condition: Archaeological potential level:	l	
Archaeological potential Detail: Modification dates:		
management:	<ul> <li>Continue to maintain.</li> <li>The National Trust guidelines for the management of historic cemeteries sh the place.</li> </ul>	
	<ul> <li>The curtilage or setting of this site shall be taken as being the title of the Lo</li> <li>Management category</li> <li>Management name</li> </ul>	ot of land that it stands on.
0		
Further comments:		
Criteria a):		
[Historical significance]		
Criteria b):		
[Historical		
association significance]		
significancej		
Criteria c): [Aesthetic/ Technical significance]		
significancej		
Criteria d): [Social/Cultural significance]	The Mendooran General Cemetery is an important element of the story of M of and memorials to generations of residents of the district. The place has a significance.	
Criteria e): [Research significance]		

SHI number 1390131 Study number

	Item name:	Mendooran General Cemetery					
	Location:	corner Mendooran Road and Denmire Road Mendooran 2842				Warrumbungle	
j	Criteria f): [Rarity]						
	Criteria g): [Representative]	The cemetery is representative of places developed in the 19th century to bury the dead. It is has a high level of local significance in this regard.					
]	ntactness/Integrity:						
	References:	Author Roy Cameron		<b>Title</b> Thematic History Coo	lah		<b>Year</b> 1992
	Studies:	Author Hickson & Camer Peter Duggan		Shire Community Based He bungle Shire Community E		<b>Number</b> dy	<b>Year</b> 2004 2018
	Parcels:	Parcel code	<b>Lot number</b> 7007 2-4	Section number	<b>Plan code</b> DP DP	<b>Plan number</b> 94740 34920	
	Latitude:	-31.829769			Longitude:	149.116549	
	Location validity:	Spatial accuracy:					
	Map name:				Map scale:		
	AMG zone:			Easting:		Northing:	
	Listing:	Name		<b>Title</b> Heritage study		Number	ListingDate 08/09/2005
	Data entry:	Data first entered:	26/10/2004	Data updated: 2	20/10/2018	Statu	s: Completed

SHI number 1390131 Study number

### Item name: Mendooran General Cemetery

Location: corner Mendooran Road and Denmire Road Mendooran 2842

Warrumbungle

#### Image:



Caption:	The view of the Mendooran General Cemetery		
Copy right:	B.J. Hickson		
Image by:	B.J. Hickson		
Image date:	05/10/2004		
Image number:			
Image url:	http://www.environment.nsw.gov.au/maritimeheritageapp/resources/Heritage/shi/139/139 0131b1.jpg		
Thumbnail url:	http://www.environment.nsw.gov.au/maritimeheritageapp/resources/Heritage/shi/139/t_13 90131b1.jpg		



SHI number 1390131 Study number

### Item name: Mendooran General Cemetery

Location: corner Mendooran Road and Denmire Road Mendooran 2842

Warrumbungle

Caption:	Headstones/Graves at the Mendooran General cemetery
Copy right:	B.J. Hickson
Image by:	B.J. Hickson
Image date:	05/10/2004
Image number:	
Image url:	http://www.environment.nsw.gov.au/maritimeheritageapp/resources/Heritage/shi/139/139
	0131b2.jpg
Thumbnail url:	http://www.environment.nsw.gov.au/maritimeheritageapp/resources/Heritage/shi/139/t_13
	90131b2.jpg

Image:



Caption:	Caste Iron etna in the Mendorran General Cemetery
Copy right:	B.J. Hickson
Image by:	B.J. Hickson
Image date:	05/10/2004
Image number:	
Image url:	http://www.environment.nsw.gov.au/maritimeheritageapp/resources/Heritage/shi/139/139
	0131b3.jpg
Thumbnail url:	http://www.environment.nsw.gov.au/maritimeheritageapp/resources/Heritage/shi/139/t_13
	90131b3.jpg

Image:

### Image missing

	Mendooran General Cemetery, view looking east at entrance gates Warrumbungle Shire Council
10 0	Peter Duggan
Image date:	20/11/2017
Image number:	
Image url:	http://www.environment.nsw.gov.au/maritimeheritageapp/resources/Heritage/shi/WebAP P/3454965921cbd0d45d881e8df5d8ab57fe9.JPG

This report was produced using the State Heritage Inventory application provided by the Heritage Division, Office of Environment and Heritage

SHI number 1390131 Study number

Item name: Mendooran General Cemetery

Location: corner Mendooran Road and Denmire Road Mendooran 2842

Warrumbungle

Thumbnail url: http://www.environment.nsw.gov.au/maritimeheritageapp/resources/Heritage/shi/WebAP P/Thumb\_test3454965921cbd0d45d881e8df5d8ab57fe9.JPG

Image:

## Image missing

Caption:	Mendooran General Cemetery, view looking south east
Copy right:	Warrumbungle Shire Council
Image by:	Peter Duggan
Image date:	20/11/2017
Image number:	
Image url:	http://www.environment.nsw.gov.au/maritimeheritageapp/resources/Heritage/shi/WebAP P/3459d9504809b4a4265be301171f7f16db4.JPG
Thumbnail url:	http://www.environment.nsw.gov.au/maritimeheritageapp/resources/Heritage/shi/WebAP P/Thumb_test3459d9504809b4a4265be301171f7f16db4.JPG

SHI number 1390127 Study number

Warrumbungle

### Item name: Mendooran Hotel (former)

Location: 75 Bandulla Street Mendooran 2842

Address:	75 Bandulla Street		Planning:	Northern
Suburb/nearest town:	Mendooran 2842			
Local govt area: State:			Parish: County:	Mendooran Napier
Other/former names:	Billabong Hotel			
Area/group/complex:			Group	ID:
Aboriginal area:	Wiradjuri			
Curtilage/boundary:				
Item type:	Built C	Group: Commercial	Category: Hotel	
Owner:				
Admin codes:	C	ode 2:	Code 3:	
Current use:	Vacant			
Former uses:	Hotel, Bed and Breakfast			
Assessed significance:	Local		Endorsed significance:	
significance: Historical notes	example of an Interwar period ho As far as is known a hotel existed 'Murragon' (0ld Merrygoen) recon Public House'.	tel constructed of face b in the Mendooran settle ded in his diary of 18th	s a good contribution to the streetsca rickwork with some modest Art De- ement as early as 1854. Robert More December, 1854, that he went to 'W 1886 constructed a flour mill on the	co detailing. e Richardson of Iendooran's
	<ul><li>building. The building was later o by W. H. Byrne for some time.</li><li>In April 1926 Peter Luckie came rebuilding of his hotel, intending</li></ul>	wned and conducted by before the licencing cou to only spend 4000 - 50 ed on 18th December, 1	ginal Mendooran Hotel, a single stor Peter Luckie from 1891 for many y art in Dubbo seeking approval to alte 00 pounds for the new building insta 926. The licensee was W. H. Byrne	ears and then leased er his plans for the ead of the planned
	The hotel was renamed the Billab 1964. In recent years it functioned	-	and is believed to have been closed.	down as a hotel in
Themes:	National theme 8. Culture 4. Settlement	State theme Leisure Accommodation	Local t	theme
Designer:				
Builder:	Mr. Palmer			
Year started:	Year comp	<b>eleted:</b> 1927	(	Circa: No

SHI number 1390127 Study number

#### Item name: Mendooran Hotel (former)

Location: 75 Bandulla Street Mendooran 2842

Warrumbungle

Physical description: The former Mendooran Hotel is a two storeyed Interwar period building constructed of face brickwork with a timber framed two storeyed verandah along the length of the façade. Above the verandah is a decorative gable facing the street with the words 'Hotel Mendooran'. The verandah is supported on large pairs of square timber posts with the upper balustrade consisting of a top and bottom rail and vertical batten balusters of varying widths. On both floors there are a number of French doors with fanlights over. Pairs of windows on the ground floor are timber framed double hung sashes with the top sash divided into nine panes. The walls are decorated with rendered bands along the heads of the windows at ground and upper floor. The base 10 courses of brickwork is paint finished. The roof is hipped and clad with corrugated iron with vented Dutch gables at each end and a small decorative gable at the front. It retains a number of face brick chimneys. Internally the building is highly intact, retaining original timber joinery, fireplaces and painted pressed metal ceilings and cornices. It consisted of 3 parlours and 14 bedrooms during its time as a hotel. Physical condition Good level: **Physical condition:** Archaeological potential level: Archaeological potential Detail: **Modification dates: Recommended** - Continue to maintain building in good order. management: - The curtilage or setting of this building shall be taken as being the title of the Lot of land that it stands on. Management: Management category Management name **Further comments:** The hotel stands as a marker of the development of the town in the early Twentieth Century. Criteria a): [Historical significance] Criteria b): [Historical association significance] Criteria c): The former Mendooran Hotel is a good example of a Interwar period hotel building with a strong prominence at [Aesthetic/ the eastern end of the commercial centre of the main street. Technical significance] Criteria d): [Social/Cultural significance] Criteria e): [Research significance] Criteria f): [Rarity]

SHI number 1390127 Study number

Warrumbungle

### Item name: Mendooran Hotel (former)

Location: 75 Bandulla Street Mendooran 2842

**Criteria g):** The former Mendooran Hotel is representative of Interwar period country hotels. [**Representative**]

#### Intactness/Integrity:

References:	Author Roy Cameron		<b>Title</b> History notes on Men	idooran Royal Hote	1	<b>Year</b> 2004
Studies:	Author Hickson & Camer Peter Duggan	ron	Title Coolah Shire Community Based H Warrumbungle Shire Community		<b>Number</b> dy	<b>Year</b> 2004 2018
Parcels:	Parcel code	Lot num		Plan code	Plan number	
		6 and 7	11	DP	758668	
Latitude:	-31.82319			Longitude:	149.123633	
Location validity:				Spatial accuracy:		
Map name:				Map scale:		
AMG zone:			Easting:		Northing:	
Listing:	Name		<b>Title</b> Heritage study		Number	<b>ListingDate</b> 08/09/2005
Data entry:	Data first entered:	26/10/2	2004 Data updated:	24/10/2018	Statu	s: Completed

SHI number 1390127 Study number

### Item name: Mendooran Hotel (former)

Location: 75 Bandulla Street Mendooran 2842

Warrumbungle

#### Image:



<b>Caption:</b>	Former Mendooran Hotel
Copy right:	B.J. Hickson
Image by:	B.J. Hickson
Image date:	05/10/2004
Image number:	
Image url:	http://www.environment.nsw.gov.au/maritimeheritageapp/resources/Heritage/shi/139/139
	0127b1.jpg
Thumbnail url:	http://www.environment.nsw.gov.au/maritimeheritageapp/resources/Heritage/shi/139/t_13
	90127b1.jpg

### Image:



Caption:The former Mendooran Hotel building.Copy right:B.J. HicksonImage by:B.J. HicksonImage date:05/10/2004

SHI number 1390127 Study number

### Item name: Mendooran Hotel (former)

Location: 75 Bandulla Street Mendooran 2842

Warrumbungle

Image number:	
Image url:	http://www.environment.nsw.gov.au/maritimeheritageapp/resources/Heritage/shi/139/139
Thumbnail url:	0127b2.jpg http://www.environment.nsw.gov.au/maritimeheritageapp/resources/Heritage/shi/139/t_13 90127b2.jpg

#### Image:



Caption:	Mendooran Hotel (former), view looking north west
Copy right:	Warrumbungle Shire Council
Image by:	Peter Duggan
Image date:	06/12/2016
Image number:	
Image url:	http://www.environment.nsw.gov.au/maritimeheritageapp/resources/Heritage/shi/WebAP P/34546d7348e6e1f40ee8dcb12c173494bf1.JPG
Thumbnail url:	http://www.environment.nsw.gov.au/maritimeheritageapp/resources/Heritage/shi/WebAP P/Thumb_test34546d7348e6e1f40ee8dcb12c173494bf1.JPG

SHI number 1390127 Study number

### Item name: Mendooran Hotel (former)

Location: 75 Bandulla Street Mendooran 2842

Warrumbungle



Caption:	Mendooran Hotel (former), view looking north
Copy right:	Warrumbungle Shire Council
Image by:	Peter Duggan
Image date:	20/11/2017
Image number:	
Image url:	http://www.environment.nsw.gov.au/maritimeher

Irl: http://www.environment.nsw.gov.au/maritimeheritageapp/resources/Heritage/shi/WebAP P/3452a39869500f547879ff2ef1f29d1c76e.JPG

Thumbnail url: http://www.environment.nsw.gov.au/maritimeheritageapp/resources/Heritage/shi/WebAP P/Thumb\_test3452a39869500f547879ff2ef1f29d1c76e.JPG

SHI number 1390127 Study number

### Item name: Mendooran Hotel (former)

Location: 75 Bandulla Street Mendooran 2842

Warrumbungle



Caption:	Mendooran Hotel (former), view looking north east
Copy right:	Warrumbungle Shire Council
Image by:	Peter Duggan
Image date:	20/11/2017
Image number:	
Image url:	http://www.environment.nsw.gov.au/maritimeheritageapp/resources/Heritage/shi/WebAP P/345c0425a6d4fc9488cae6cbd4732b475ce.JPG

Thumbnail url: http://www.environment.nsw.gov.au/maritimeheritageapp/resources/Heritage/shi/WebAP P/Thumb\_test345c0425a6d4fc9488cae6cbd4732b475ce.JPG

SHI number 1390122 Study number

Warrumbungle

### Item name: Mendooran Mechanics Institute Hall

Location: 53 Bandulla Street Mendooran 2842

Address:	53 Bandulla Street		Planning: Northern
ıburb/nearest town:	Mendooran 2842		
Local govt area:	Warrumbungle		Parish: Mendooran
State:			County: Napier
Other/former names:	Mendooran Hall		
Area/group/complex:			Group ID:
Aboriginal area:	Wiradjuri		
Curtilage/boundary:			
Item type:	Built	Group: Community Facilities	Category: Mechanics' Institute
Owner:			
Admin codes:		Code 2:	Code 3:
Current use:	Public Hall		
	Mechanics Institute		
		<b>F</b>	1
ssessed significance:			lorsed significance:
	An outstanding Mechanics Ins	titute hall that testifies to the comm	nitment of the community in its establishment
significance:	building is well executed and i	tions made by Ferdinand Pericles makes a significant contribution to	Manusu. This interesting Spanish Mission style the streetscape. The hall has been a centre for
Historical notes	building is well executed and a community celebration and ac The Mendooran Mechanics In Committee and the Mendooran	ations made by Ferdinand Pericles makes a significant contribution to tivity in Mendooran from its constru- stitute Hall was erected in 1935 for a community for a number of years	Manusu. This interesting Spanish Mission style the streetscape. The hall has been a centre for
Historical notes	building is well executed and a community celebration and ac The Mendooran Mechanics In Committee and the Mendooran prominent citizen Ferdinand P A timber weatherboard Mecha	ations made by Ferdinand Pericles makes a significant contribution to tivity in Mendooran from its constr stitute Hall was erected in 1935 for a community for a number of years ericles Manusu. William Innes Ker mics' Institute c.1903 existed on the located further back on the site and	Manusu. This interesting Spanish Mission style the streetscape. The hall has been a centre for ruction in 1935 to the present day. 2,100 pounds following fundraising by the Significant contributions were made by r of Rawson Place, Sydney was the architect.
Historical notes	building is well executed and a community celebration and ac The Mendooran Mechanics In Committee and the Mendooran prominent citizen Ferdinand P A timber weatherboard Mecha in the growing town. It was ref hall. This building was later de The Major, the Hon. J. B. Shan people present. The speakers a	nakes a significant contribution to makes a significant contribution to tivity in Mendooran from its constri- stitute Hall was erected in 1935 for a community for a number of years ericles Manusu. William Innes Ker unics' Institute c.1903 existed on the located further back on the site and emolished in 1987. Ind lay the foundation stone for the t the ceremony said it was one of M	Manusu. This interesting Spanish Mission style the streetscape. The hall has been a centre for ruction in 1935 to the present day. 2,100 pounds following fundraising by the S. Significant contributions were made by rr of Rawson Place, Sydney was the architect.
Historical notes	building is well executed and n community celebration and ac The Mendooran Mechanics In Committee and the Mendooran prominent citizen Ferdinand P A timber weatherboard Mecha in the growing town. It was rel hall. This building was later de The Major, the Hon. J. B. Shan people present. The speakers a hall was quick and the Hon. J. December 18th. Following its opening the hall Harry Weekes already ran pict	nakes a significant contribution to investigation of the second structure of the second stitute Hall was erected in 1935 for a community for a number of years ericles Manusu. William Innes Ker nics' Institute c.1903 existed on the located further back on the site and emolished in 1987. Ind lay the foundation stone for the t the ceremony said it was one of M B. Shand was invited back to perfor was leased by Fred Jones for the sl ure shows in the previous mechanic	Manusu. This interesting Spanish Mission style the streetscape. The hall has been a centre for ruction in 1935 to the present day. 2,100 pounds following fundraising by the Significant contributions were made by rr of Rawson Place, Sydney was the architect. e site but was deemed inadequate for its purpose reused as the supper room to serve the new hall on October 2nd, 1935 with more than 400 Mendooran's greatest days. The erection of the orm the opening ceremony on Wednesday, howing of films, which were held on Saturdays.
Historical notes of provenance:	building is well executed and n community celebration and ac The Mendooran Mechanics In Committee and the Mendooran prominent citizen Ferdinand P A timber weatherboard Mecha in the growing town. It was rel hall. This building was later de The Major, the Hon. J. B. Shan people present. The speakers a hall was quick and the Hon. J. December 18th. Following its opening the hall Harry Weekes already ran pict	nakes a significant contribution to investigation of the second structure of the second stitute Hall was erected in 1935 for a community for a number of years ericles Manusu. William Innes Ker nics' Institute c.1903 existed on the located further back on the site and emolished in 1987. Ind lay the foundation stone for the t the ceremony said it was one of M B. Shand was invited back to perfor was leased by Fred Jones for the sl ure shows in the previous mechanic	Manusu. This interesting Spanish Mission style the streetscape. The hall has been a centre for ruction in 1935 to the present day. 2,100 pounds following fundraising by the S. Significant contributions were made by r of Rawson Place, Sydney was the architect. e site but was deemed inadequate for its purpose reused as the supper room to serve the new hall on October 2nd, 1935 with more than 400 Mendooran's greatest days. The erection of the prm the opening ceremony on Wednesday, howing of films, which were held on Saturdays. cs institute hall on the site and sold the business
Historical notes of provenance:	building is well executed and a community celebration and ac The Mendooran Mechanics In Committee and the Mendooran prominent citizen Ferdinand P A timber weatherboard Mecha in the growing town. It was ref hall. This building was later de The Major, the Hon. J. B. Shar people present. The speakers a hall was quick and the Hon. J. December 18th. Following its opening the hall Harry Weekes already ran pict to Frederick George Jones in 1 <b>National theme</b>	nakes a significant contribution to inakes a significant contribution to tivity in Mendooran from its constri- stitute Hall was erected in 1935 for a community for a number of years ericles Manusu. William Innes Ken inics' Institute c.1903 existed on the located further back on the site and emolished in 1987. Ind lay the foundation stone for the t the ceremony said it was one of M B. Shand was invited back to perfe- was leased by Fred Jones for the sl ure shows in the previous mechani 935 who ran the films until 1945. State theme	Manusu. This interesting Spanish Mission style the streetscape. The hall has been a centre for ruction in 1935 to the present day. 2,100 pounds following fundraising by the S. Significant contributions were made by rr of Rawson Place, Sydney was the architect. e site but was deemed inadequate for its purpose reused as the supper room to serve the new hall on October 2nd, 1935 with more than 400 Mendooran's greatest days. The erection of the orm the opening ceremony on Wednesday, howing of films, which were held on Saturdays. cs institute hall on the site and sold the business The projectors were last used 40 years ago.
Historical notes of provenance:	building is well executed and a community celebration and ac The Mendooran Mechanics In Committee and the Mendooran prominent citizen Ferdinand P A timber weatherboard Mecha in the growing town. It was rel hall. This building was later de The Major, the Hon. J. B. Shan people present. The speakers a hall was quick and the Hon. J. December 18th. Following its opening the hall Harry Weekes already ran pict to Frederick George Jones in 1 <b>National theme</b> 8. Culture	nakes a significant contribution to makes a significant contribution to tivity in Mendooran from its constri- stitute Hall was erected in 1935 for a community for a number of years ericles Manusu. William Innes Ker nics' Institute c.1903 existed on the located further back on the site and emolished in 1987. Ind lay the foundation stone for the t the ceremony said it was one of M B. Shand was invited back to perfor was leased by Fred Jones for the sh ure shows in the previous mechani 935 who ran the films until 1945. State theme Leisure	Manusu. This interesting Spanish Mission style the streetscape. The hall has been a centre for ruction in 1935 to the present day. 2,100 pounds following fundraising by the S. Significant contributions were made by rr of Rawson Place, Sydney was the architect. e site but was deemed inadequate for its purpose reused as the supper room to serve the new hall on October 2nd, 1935 with more than 400 Mendooran's greatest days. The erection of the orm the opening ceremony on Wednesday, howing of films, which were held on Saturdays. cs institute hall on the site and sold the business The projectors were last used 40 years ago.
Historical notes of provenance:	<ul> <li>building is well executed and a community celebration and action</li> <li>The Mendooran Mechanics Into Committee and the Mendooran prominent citizen Ferdinand P</li> <li>A timber weatherboard Mechanin the growing town. It was reaction hall. This building was later defined to the major, the Hon. J. B. Sharpeople present. The speakers and hall was quick and the Hon. J. December 18th.</li> <li>Following its opening the hall Harry Weekes already ran pict to Frederick George Jones in 1</li> <li>National theme</li> <li>8. Culture</li> </ul>	nakes a significant contribution to makes a significant contribution to tivity in Mendooran from its constri- stitute Hall was erected in 1935 for a community for a number of years ericles Manusu. William Innes Ken nics' Institute c.1903 existed on the located further back on the site and emolished in 1987. Ind lay the foundation stone for the t the ceremony said it was one of N B. Shand was invited back to perfe- was leased by Fred Jones for the sh ure shows in the previous mechani 935 who ran the films until 1945. State theme Leisure Social institutions	Manusu. This interesting Spanish Mission style the streetscape. The hall has been a centre for ruction in 1935 to the present day. 2,100 pounds following fundraising by the S. Significant contributions were made by rr of Rawson Place, Sydney was the architect. e site but was deemed inadequate for its purpose reused as the supper room to serve the new hall on October 2nd, 1935 with more than 400 Mendooran's greatest days. The erection of the orm the opening ceremony on Wednesday, howing of films, which were held on Saturdays. cs institute hall on the site and sold the business The projectors were last used 40 years ago.
Historical notes of provenance: Themes:	<ul> <li>building is well executed and a community celebration and act The Mendooran Mechanics Int Committee and the Mendooran prominent citizen Ferdinand P</li> <li>A timber weatherboard Mechanin the growing town. It was reliant the growing town. It was reliant. This building was later defined to the Major, the Hon. J. B. Sharpeople present. The speakers a hall was quick and the Hon. J. December 18th.</li> <li>Following its opening the hall Harry Weekes already ran pict to Frederick George Jones in 1</li> <li>National theme</li> <li>8. Culture</li> <li>9. Phases of Life</li> </ul>	nakes a significant contribution to makes a significant contribution to tivity in Mendooran from its constri- stitute Hall was erected in 1935 for a community for a number of years ericles Manusu. William Innes Ker nics' Institute c.1903 existed on the located further back on the site and emolished in 1987. Ind lay the foundation stone for the t the ceremony said it was one of M B. Shand was invited back to perfe- was leased by Fred Jones for the sl ure shows in the previous mechani 935 who ran the films until 1945. State theme Leisure Social institutions Birth and Death	Manusu. This interesting Spanish Mission style the streetscape. The hall has been a centre for ruction in 1935 to the present day. 2,100 pounds following fundraising by the S. Significant contributions were made by rr of Rawson Place, Sydney was the architect. e site but was deemed inadequate for its purpose reused as the supper room to serve the new hall on October 2nd, 1935 with more than 400 Mendooran's greatest days. The erection of the orm the opening ceremony on Wednesday, howing of films, which were held on Saturdays. cs institute hall on the site and sold the business The projectors were last used 40 years ago.
Historical notes of provenance: Themes:	<ul> <li>building is well executed and a community celebration and action</li> <li>The Mendooran Mechanics Into Committee and the Mendooran prominent citizen Ferdinand P</li> <li>A timber weatherboard Mechanin the growing town. It was refinant the growing town. It was refinant. This building was later defined to the major, the Hon. J. B. Sharpeople present. The speakers and hall was quick and the Hon. J. December 18th.</li> <li>Following its opening the hall Harry Weekes already ran pict to Frederick George Jones in 1</li> <li>National theme</li> <li>8. Culture</li> <li>9. Phases of Life</li> <li>9. Phases of Life</li> </ul>	nakes a significant contribution to makes a significant contribution to tivity in Mendooran from its constri- stitute Hall was erected in 1935 for a community for a number of years ericles Manusu. William Innes Ker nics' Institute c.1903 existed on the located further back on the site and emolished in 1987. Ind lay the foundation stone for the t the ceremony said it was one of M B. Shand was invited back to perfe- was leased by Fred Jones for the sl ure shows in the previous mechani 935 who ran the films until 1945. State theme Leisure Social institutions Birth and Death	Manusu. This interesting Spanish Mission style the streetscape. The hall has been a centre for ruction in 1935 to the present day. 2,100 pounds following fundraising by the Significant contributions were made by r of Rawson Place, Sydney was the architect. e site but was deemed inadequate for its purpose reused as the supper room to serve the new hall on October 2nd, 1935 with more than 400 Mendooran's greatest days. The erection of the orm the opening ceremony on Wednesday, howing of films, which were held on Saturdays. cs institute hall on the site and sold the business The projectors were last used 40 years ago.

SHI number 1390122 Study number

#### Item name: Mendooran Mechanics Institute Hall

Location: 53 Bandulla Street Mendooran 2842

Warrumbungle

**Physical description:** A large Interwar period Spanish Mission style building constructed of rendered brickwork with a gabled roof clad in corrugated iron. The façade has a tall, shaped parapet in roughcast render with a scalloped top edge, a central narrow vent and below that a window and pseudo balcony. The front porch is recessed and is accessed through three archways and to each side of this is a timber framed double hung window, each sash divided into six panes, with a half round arched recess above which is finished in coloured tile. Other Spanish motifs on the front are short sections of Spanish tiles above the Archways. The interior has a large hall space with a Mansard style ceiling with an entrance vestibule, male and female toilets and projector room above at the southern end and a stage and dressing rooms at the northern end. The internal walls are plastered and the ceiling is lined in fibrous cement sheets with timber cover battens. Along the centre of the ceiling are vents, which are screened in lattice. Along the side external walls is a dado rail and 4 timber framed double hung windows with each sash divided into 9 panes with a third fixed sash at the top. There is an ornate Art Deco style plaster proscenium arch to the stage opening and the original stage curtains. Art Deco style wrought iron balustrades lead up the stage on either side. In the lobby the original ticket booth stands. An open timber riser stair leads to the upper floor projection box. A doorway on the eastern wall leads to a later kitchen addition. On the walls in the hall there are some memorials. One memorial reads:

'This plaque has been placed here the follow members of the Committee of the Mechanics Institute of Mendooran, to perpetuate the name of F. Pericles Manusu Esqu. as a tribute to his enthusiastic and untiring efforts in accomplishing the work of having this magnificent hall erected for the benefit of its citizens of the district. 18th /12/1935'.

The original plans of the hall hang nearby. They were produced by the architect W. Innes Kerr, Rawson Place, Sydney.

An honour roll also hangs on the wall that commemorates men from the Mendooran and Merygoen district 'who volunteered for the service of the empire in the great European War of 1914 to 1916.' There are 46 names on the Roll.

Physical condition level: Physical condition: fair to good Archaeological potential level:

Archaeological potential Detail:

Modification dates: Kitchen addition c.1998.

**Recommended** - Continue to maintain building in good order.

- **management:** Movable heritage items such as the original architectural plans, projectors and the stage curtains and mechanism should be retained and preserved.
  - Record, photograph, research any changes to the place.
  - Continue to record the history of the place.
  - The curtilage or setting of this building shall be taken as being the title of the Lot of land that it stands on.

Management name

Management: Management category

Further comments: High level of integrity

Criteria a): [Historical significance]

SHI number 1390122 Study number

	Item name:	Mendooran Me	echanics Institu	ite Hall			
	Location:	53 Bandulla Stre	et Mendooran 28	342		Warru	mbungle
	[Historical association	The Mendooran Mechanics Institute Hall has direct associations with the Mendooran community who participated in raising funds for its construction including the Lions Club who helped pay for the film projector and bathroom fixtures. Ferdinand Pericles Manusu, a prominent citizen of Mendooran contributed substantial funds for the building and a plaque is dedicated to him within the hall.					projector
	[Aesthetic/	building. It is an	The Mendooran Mechanics Institute Hall is an outstanding example of an Interwar period Spanish Mission style building. It is an import example of the work of the architect William Innes Kerr. The original architectural plans have been framed and are displayed within the hall.				
	Criteria d): [Social/Cultural significance]			te Hall has been the focus of course of cours community celebrations	-	y and entertainmen	t for the
	Criteria e): [Research significance]						
	Criteria f): [Rarity]			ute Hall is a locally rare exam ium which retains its original	• •	lission style buildin	g. It has a
	Criteria g): [Representative]						
]	Intactness/Integrity:	The Mendooran M	Aechanics Institu	te Hall retains a high degree o	of integrity.		
	References:	<b>Author</b> Barbara Hickson		Title information obtained or	n site.		Year
	Studies:	<b>Author</b> Hickson & Came Peter Duggan		Shire Community Based Her nbungle Shire Community Ba		<b>Number</b> y	<b>Year</b> 2004 2018
	Parcels:	Parcel code	<b>Lot number</b> 6	Section number 2	<b>Plan code</b> DP	<b>Plan number</b> 758668	
	Latitude:	-31.822857			Longitude:	149.121431	
	Location validity:			SF	oatial accuracy:		
	Map name:				Map scale:		
	AMG zone:			Easting:		Northing:	
	Listing:	Name		<b>Title</b> Heritage study		Number	<b>ListingDate</b> 08/09/2005
	Data entry:	Data first entered	: 26/10/2004	Data updated: 21	/10/2018	Statu	s: Completed

SHI number 1390122 Study number

#### Item name: Mendooran Mechanics Institute Hall

Location: 53 Bandulla Street Mendooran 2842

Warrumbungle

#### Image:



Caption:Mendooran Hall (former Mechanics Institute)Copy right:B.J. HicksonImage by:B.J. HicksonImage date:05/10/2004Image number:Image url:Image url:http://www.environment.nsw.gov.au/maritimeheritageapp/resources/Heritage/shi/139/139<br/>0122b.jpgThumbnail url:http://www.environment.nsw.gov.au/maritimeheritageapp/resources/Heritage/shi/139/t\_13<br/>90122b.jpg

SHI number 1390122 Study number

#### Item name: Mendooran Mechanics Institute Hall

Location: 53 Bandulla Street Mendooran 2842

Warrumbungle



Caption:	<ul> <li>n: Mendooran Mechanics Institute Hall, view looking north</li> </ul>			
Copy right:	Warrumbungle Shire Council			
Image by:	Peter Duggan			
Image date:	06/12/2016			
Image number:				
Image url:	http://www.environment.nsw.gov.au/maritimeheritageapp/resources/Heritage/shi/WebAP			
Thumbnail url:	P/345e3dd2101dad24f71aeafe60b7a2e00c2.JPG http://www.environment.nsw.gov.au/maritimeheritageapp/resources/Heritage/shi/WebAP P/Thumb_test345e3dd2101dad24f71aeafe60b7a2e00c2.JPG			

SHI number 1390122 Study number

### Item name: Mendooran Mechanics Institute Hall

Location: 53 Bandulla Street Mendooran 2842

Warrumbungle



Caption:	: Mendooran Mechanics Institute Hall, view looking north west			
Copy right:	Warrumbungle Shire Council			
Image by:	: Peter Duggan			
Image date:	e: 06/12/2016			
Image number:				
Image url:	http://www.environment.nsw.gov.au/maritimeheritageapp/resources/Heritage/shi/WebAP			
	P/34543034f338d18464b811940f4df5a4904.JPG			
Thumbnail url:	http://www.environment.nsw.gov.au/maritimeheritageapp/resources/Heritage/shi/WebAP			
	P/Thumb_test34543034f338d18464b811940f4df5a4904.JPG			

SHI number 1390129 Study number Heritage Day 4

Warrumbungle

#### Item name: Mendooran War Memorials

Location: 62 Bandulla Street Mendooran 2842

Address:	62 Bandulla Street			Planning:	Northern
Suburb/nearest town:	Mendooran 2842				
Local govt area:	Warrumbungle			Parish:	Mendooran
State:	NSW			County:	Napier
Other/former names:					
Area/group/complex:				Group	ID:
Aboriginal area:	Wiradjuri				
Curtilage/boundary:					
Item type:	Built G	Group:	Monuments and Memorials	Category: Memo	rials
Owner:					
Admin codes:	С	Code 2:		Code 3:	
Current use:	War memorials				
Former uses:	War memorials				
Assessed significance:	Local		Endorsed si	gnificance:	
	Important memorial to the local m Kookaburra March of 1916, a recu through Mendooran.		-		

SHI number 1390129 Study number Heritage Day 4

#### Item name: Mendooran War Memorials

Physical

Location: 62 Bandulla Street Mendooran 2842

Warrumbungle

Historical notes Although there were ten recruiting Marches during World War I, only two of them commenced from the same of provenance: region. These were the 'Cooee March' which left Gilgandra, on Sunday 10th October, 1915 and ended in Sydney, 535km away on Friday 12th November, 1915; and the 'Kookaburra March' which commenced at Tooraweenah on Wednesday 12th January, 1916 and ended in Bathurst on Thursday 3rd February, 1916, a distance of 378km. After leaving Tooraweenah, the Kookaburras marched through Yarragrin, Mendooran, Boomley, Cobbora,

Dunedoo, Craboon, Birriwa, Tallawang, Gulgong, Mudgee, Havilah, Lue, Rylstone, Kandos, Clandulla, Ilford, Running Stream, Capertee, Ben Bullen, Portland, Meadow Flat, Yetholme and finally to Bathurst They started with 25 recruits and ended upon with 92 enrolees.

The marchers after two days out from Tooraweenah reached Mendooran. Several days prior to their arrival at Mendooran a public farewell had been given to those local Kookaburra volunteers, James Cameron, William Grosbie, Charles East, Glaude Richard Meers, and George Hugh Morrison These marchers at Mendooran were joined by George L Fernnamore, William Robert Goldfinch, Vivian Ernest Meers, Edward Monk, George Andrew Snodgrass and M. J. Walsh, making a total of eleven volunteers from Mendooran. One of the marchers from Tooraweenah recorded in his diary;

'Mendooran residents turned out to give us a great welcome, and the mounted police escorted the Kookaburras into town for a couple of miles. We met the medical officer here, and he passed 37 men, with only 3 rejects. We had a fine concert that night, and several recruiting speeches'.

A re-enactment of the March from Tooraweenah to Bathurst, organised by Brian Bywater, of Gueire and later of Gilgandra took place in January 1996 on the 80th anniversary of the March. An attempt was made to replicate as closely as possible the original march. Therefore a concert was held in Mendooran on the night the re-enactment marchers reached Mendooran. The concert was attended by several hundred people as James Morrison, the noted trumpeter and his brother John a drummer, volunteered their services and performed in the

Mendooran-Merrygoen Services Club Hall. James and John's great uncle was George Hugh Morrison who joined the Kookaburra Marchers at Mendooran. George was killed in action in France on 10th October 1917, as was another Mendooran enrolee, William Robert Goldfinch.

The commemorative plaque outside the front of the Mendooran-Merrygoen Services Club was provided by the local branch of the Returned Services League. Brian Bywater, the organiser, was assisted by Local Kookaburra March Re-enactment Committees formed at Tooraweenah, Mendooran and Dunedoo.

The war memorial cenotaph was organised by the Mendooran War Memorial Committee and was constructed in 1954. The ex-servicemen's club donated 500 pounds to the committee for the work.

Themes:	<b>National theme</b> 9. Phases of Life		<b>State theme</b> Birth and Death	Local theme
	7. Governing		Defence	
Designer:	Mr. Wallace, architect			
Builder:	F. C. Harrod			
Year started:	1954	Year completed:	1996	Circa: No
Physical description:	The War Memorials are in the grounds of the Mendooran and Merrygoes Soldiers Club. One memorial is a low brick wall in a half circle, approx. 1.2 metres high, constructed of red textured bricks. There are two plaques on the ends of the walls: the plaque on the left lists the local men who died in World War I, 1914-1918 and the other to the men who died in World War II, 1939-1945. Around the wall are metal letters forming the words: '1914-1918 to our beloved dead 1939-1945.' In the centre of the circle is a bronze sun dial atop a small brick pillar.			
Physical condition level:		y who joined the Ko	ookaburra March. The	ich commemorates the 23 men from Mendooran, plaque inscription states: '14-1-1916 - 3-2-1916 -1996'.

SHI number 1390129 Study number Heritage Day 4

#### Item name: Mendooran War Memorials

Location: 62 Bandulla Street Mendooran 2842

Warrumbungle

Physical condition: Archaeological potential level:	l					
Archaeological potential Detail: Modification dates:						
Recommended management:	1. Continue to maintain.					
Management:	Management category		Management name			
Further comments:						
Criteria a): [Historical significance]	The Mendooran War Mer commemorating the local part in the Kookaburra M Tooraweena to Bathurst.	men who paid the ultim	ate sacrifice in both Wo	rld Wars and	l also the men who	
Criteria b): [Historical association significance]						
Criteria c): [Aesthetic/ Technical significance]						
Criteria d): [Social/Cultural significance]	The Mendooran War Men	morials have special sign	ificance to the families	of the memo	rialised local men	
Criteria e): [Research significance]						
Criteria f): [Rarity]						
	The Mendooran War Mer memorialise those who er	-				
Intactness/Integrity:						
References:	Author Roy Cameron	<b>Title</b> Kookabur	ra March Memorial at M	Iendooran		<b>Year</b> 2004
Studies:	Author Hickson & Cameron Peter Duggan Peter Duggan	Warrumbungle Shire C	ity Based Heritage Stud ommunity Based Herita ommunity Based Herita	ge Study	<b>Number</b> Heritage Day 4	<b>Year</b> 2004 2018 2018

This report was produced using the State Heritage Inventory application provided by the Heritage Division, Office of Environment and Heritage

SHI number 1390129 Study number Heritage Day 4

#### Item name: Mendooran War Memorials

Location:	62 Bandulla Street Mendooran 2842			Warrumbungle		
Parcels:	Parcel code	Lot number	Section number	Plan code	Plan number	
Latitude:	-31.823244			Longitude:	149.121027	
Location validity:				Spatial accuracy:		
Map name:				Map scale:		
AMG zone:			Easting:		Northing:	
Listing:	Name		<b>Title</b> Heritage study		Number	<b>ListingDate</b> 08/09/2005
Data entry:	Data first entered:	26/10/2004	Data updated:	24/10/2018	Statu	s: Completed

SHI number 1390129 Study number Heritage Day 4

#### Item name: Mendooran War Memorials

Location: 62 Bandulla Street Mendooran 2842

Warrumbungle

#### Image:



<b>Caption:</b>	War Memorial Mendooran
Copy right:	B.J. Hickson
Image by:	B.J. Hickson

Image date: 05/10/2004

Image number:

(

- Image url: http://www.environment.nsw.gov.au/maritimeheritageapp/resources/Heritage/shi/139/139 0129b1.jpg
- Thumbnail url: http://www.environment.nsw.gov.au/maritimeheritageapp/resources/Heritage/shi/139/t\_13 90129b1.jpg

SHI number 1390129 Study number Heritage Day 4

Page 6 of 9

#### Item name: Mendooran War Memorials

Location: 62 Bandulla Street Mendooran 2842

Warrumbungle



Caption:	WWI Memorial Mendooran
Copy right:	B.J. Hickson
Image by:	B.J. Hickson
Image date:	05/10/2004
Image number:	
Image url:	http://www.environment.nsw.gov.au/maritimeheritageapp/resources/Heritage/shi/139/139 0129b2.jpg
Thumbnail url:	http://www.environment.nsw.gov.au/maritimeheritageapp/resources/Heritage/shi/139/t_13 90129b2.jpg

SHI number 1390129 Study number Heritage Day 4

#### Item name: Mendooran War Memorials

**Location:** 62 Bandulla Street Mendooran 2842

Warrumbungle



### Caption: WWII Memorial Mendooran

Caption.	
Copy right:	B.J. Hickson
Image by:	B.J. Hickson
Image date:	05/10/2004
Image number:	
Image url:	http://www.environment.nsw.gov.au/maritimeheritageapp/resources/Heritage/shi/139/139
	0129b3.jpg
Thumbnail url:	http://www.environment.nsw.gov.au/maritimeheritageapp/resources/Heritage/shi/139/t_13 90129b3.jpg

SHI number 1390129 Study number Heritage Day 4

#### Item name: Mendooran War Memorials

Location: 62 Bandulla Street Mendooran 2842

Warrumbungle



Caption: Kookaburra March Memorial

Caption:	
Copy right:	B.J. Hickson
Image by:	B.J. Hickson
Image date:	05/10/2004
Image number:	
Image url:	http://www.environment.nsw.gov.au/maritimeheritageapp/resources/Heritage/shi/139/139
	0129b4.jpg
Thumbnail url:	http://www.environment.nsw.gov.au/maritimeheritageapp/resources/Heritage/shi/139/t_13
	90129b4.jpg
Image:	

SHI number 1390129 Study number Heritage Day 4

#### Item name: Mendooran War Memorials

Location: 62 Bandulla Street Mendooran 2842

Warrumbungle



Caption:	Mendooran War Memorials, view looking south
Copy right:	Warrumbungle Shire Council
Image by:	Peter Duggan
Image date:	20/11/2017
Image number:	
Image url:	http://www.environment.nsw.gov.au/maritimeheritageapp/resources/Heritage/shi/WebAP
Thumbnail url:	P/345d9867f8c14c64b4194b95b4cb047ae30.JPG http://www.environment.nsw.gov.au/maritimeheritageapp/resources/Heritage/shi/WebAP P/Thumb_test345d9867f8c14c64b4194b95b4cb047ae30.JPG

SHI number 1390172 Study number Heritage Day 9

Warrumbungle

### Item name: Merrygoen Anglican Church (former)

Location: 32 Denman Street Merrygoen 2831

Addusses	22 Demman Street		Diarrain an Martham
Address:	32 Denman Street		Planning: Northern
Suburb/nearest town:	Merrygoen 2831		
Local govt area:	Warrumbungle		Parish: Mendooran
State:	NSW		County: Napier
Other/former names:	St Mary the Virgin		
Area/group/complex:			Group ID:
Aboriginal area:			
Curtilage/boundary:			
Item type:	Built	Group: Religion	Category: Church
Owner:			
Admin codes:		Code 2:	Code 3:
Current use:	Private residence		
Former uses:	Anglican Church		
Assessed significance:	Local		Endorsed significance:
		•	Merrygoen. Aesthetically outstanding and a rare country work of architect Louis R. Williams, a key practitioner of

SHI number 1390172 Study number Heritage Day 9

Warrumbungle

#### Item name: Merrygoen Anglican Church (former)

Location: 32 Denman Street Merrygoen 2831

Historical notes In the 1880's Anglicans in the Merrygoen area were given church services by a minister driving a horse and of provenance: buggy from distant Cassilis and later Coolah, which was then in the Diocese of Newcastle. The church parish of Coolah was formed in the year 1890 to serve Coolah, Dunedoo, Cobbora, Redbank, Turee, Leadville, Mendooran, Elong Elong, Denison Town, Binnaway and Merrygoen. Six years later the Coolah parish was transferred from the Diocese of Newcastle to the Diocese of Bathurst.

> The early services were held in private homes and later in the Merrygoen Public Hall, as were services of other denominations. On 24th August, 1924 the Rev. Wallace J. Conran, who was parish rector from 1922 to 1926, conducted the first service of Holy Communion in the Merrygoen Hall, there being eleven communicants. In that year at Merrygoen he conducted 13 Sunday services, held 3 baptisms, 2 confirmations and 47 acts of communion. The Rev. Conran gave some 'straight talk' an the 'Diocese of Bathurst Church News' early in 1924. He said that the Merrygoen Anglicans needed to pull themselves together as services could be given elsewhere if they were not appreciated. He concluded by saying that Merrygoen 'started well, and then had grown tired.'

> The Rev. Clement Henry Searle commenced his ministry in the Coolah parish in 1926 and in the late 1920s recognised the need for the construction of an Anglican Church at Merrygoen. On 1st October 1933, he wrote 'It is plain that this centre will do its bit for the Parish and be encouraged to go forward with plans for a church building in the near future'. His successor Rev. John Stafford Frederick Farrer supported the move for a new church and set up a finance raising committee. Land for the new church was donated by Mrs. George Milling (nee Johnstone), and the foundation stone was laid by Rt. Rev. Dr. Crotty, Lord Bishop of Bathurst on 11th October, 1934.

As it was depression years, the whole of the funds for the building of the church could not be raised by donations, so it was necessary to borrow the balance from the Bank of New South Wales at Mendooran. The financial burden was lightened due to the fact that the Bishop, Dr. Grotty, would not approve of a brick building insisting it be constructed of timber. The Bishop had experienced difficulties through out the West with brick building foundations sinking due to the black soil on which they were situated.

The design for the proposed church building was prepared by Louis R. Williams, who was a well-known ecclesiastical architect. He was noted for the quality of brickwork on his jobs, and examples of his brilliant applications of this modest material can be found in many churches and cathedrals in the eastern states of Australia. Louis Williams also designed a stage of construction for the Cathedral at Bathurst. This makes the 'St Mary the Virgin' Anglican Church at Merrygoen unique as it is one of the few weatherboard clad country churches designed by a noted architect.

The builder of the church was Mr. J. Greenaway of Mendooran, who had donated the foundation stone. Other donations were the organ, altar rails, Bishop's chair, altar cloths, kneelers etc. The construction of the church was completed in early 1935. On 1st May, 1935 during the feast of Saints Phillip and James, the new church was opened and dedicated to the Glory of God in honour of St. Mary the Virgin, by the Rt. Rev. A. L. Wylde, Bishop Coadjutor, of the Diocese of Bathurst. People travelled many miles to be present on such a momentous occasion for the Merrygoen area and the church was crowded to capacity when the Bishop, vested in Cope and Mitre, knocked on the west door.

The actual consecration of the church did not take place until 27th October 1946 when the church was free of debt. The first marriage in the church was Raymond Clifford McKenna to Stella Rosetta Martin on 27th July 1935. Four persons were confirmed by Bishop Wylde on 3rd June 1935, one being Charles Edward Gendecourt Nott, who was president of the Coolah Shire Council from 1969 to 1987, and recipient of the Order of Australia Medal awarded for services to the community.

Themes:	National theme 8. Culture	State theme Religion	Local theme
	8. Culture	Creative endeavour	
	9. Phases of Life	Persons	
Designer:	Louis Williams		

Date:

28/10/2018

SHI number 1390172 Study number Heritage Day 9

Item name:	Merrygoen Anglican Church (former)	
Location:	32 Denman Street Merrygoen 2831	Warrumbungle
Builder	J. Greenaway	
Year started:	Year completed: 1935	Circa: No
Physical description:	This church was devoted to 'Saint Mary the Virgin' in 1934. It was designed commemorative stone on the base of the church reads 'AMDC This stone we Bishop of Bathurst, 11th October 1934'.	
	A timber framed and weatherboard clad church building is aesthetically interbay-shaped sanctuary area and a high pitched Mansard style ceiling. At one in a gambrel style small hip, originally surmounted by a wooden cross, since high within the gambrel end. Two roof hips extend out over the entry porch enclosed with a weatherboard clad balustrade. Here an unusual pair of doors are timber panelled with slots of glazing.	end of the building the roof finishes e removed. A pair of windows sit and the vestry. The porch is partially
	Internally the building is also very interesting because of it use of natural me dado rail in timber lining boards, and Canite with expressed cover battens al are tall and slender, in diamond pattern leadlights in obscure white glass, wi top. The timber casement sashes have shaped gothic arched heads. The door framed ledged and braced doors.	bove. Windows in the sanctuary area ith rose coloured obscure glass at the
Physical condition		
level:		
Physical condition: Archaeological potential level:		
Archaeological potential Detail: Modification dates:		
management:	<ul> <li>Continue to maintain building in good order.</li> <li>The curtilage or setting of this building shall be taken as being the place as</li> </ul>	described and an area of 10 metres
	around it. Management category Management name	
	Management category Management name	
urther comments:		
Criteria a): [Historical significance]		
Criteria b): [Historical association significance]	The church is associated with Louis Reginald Williams (1890-1960), a noted period.	l ecclesiastical architect of the
,	It is a fine example of a Interwar period Gothic style church constructed of ti corrugated iron roof.	imber weatherboard walls with a
Criteria d): [Social/Cultural significance]		

SHI number 1390172 Study number Heritage Day 9

Item name:	Merrygoen Ang	glican Church (f	former)			
Location:	32 Denman Stree	t Merrygoen 2831			Warrun	nbungle
Criteria e): [Research significance]						
Criteria f): [Rarity]	Merrygoen Angl the region.	ican Church is a ra	are example of a timber w	veatherboard church by	/ Louis Reginald W	illiams in
Criteria g): [Representative]						
Intactness/Integrity:						
References:	Author Roy Cameron		<b>Title</b> Merrygoen Anglican	Church		<b>Year</b> 2005
Studies:	Author Hickson & Came Peter Duggan		Shire Community Based I bungle Shire Community		<b>Number</b> Heritage Day 9	<b>Year</b> 9 2004 2018
Parcels:	Parcel code	<b>Lot number</b> 3	<b>Section number</b> 2	Plan code	<b>Plan number</b> 758674	
Latitude:	-31.825354			Longitude: 1	49.232246	
Location validity:				Spatial accuracy:		
Map name:				Map scale:		
AMG zone:			Easting:		Northing:	
Listing:	Name		<b>Title</b> Heritage study		Number	<b>ListingDate</b> 08/09/2005
Data entry:	Data first entered	16/11/2004	Data updated:	26/10/2018	Status	: Completed

SHI number 1390172 Study number Heritage Day 9

### Item name: Merrygoen Anglican Church (former)

Location: 32 Denman Street Merrygoen 2831

Warrumbungle

#### Image:



Caption:	Merrygoen Anglican Church (former), view looking north east
Copy right:	Warrumbungle Shire Council
Image by:	Peter Duggan
Image date:	07/12/2017
Image number:	
Image url:	http://www.environment.nsw.gov.au/maritimeheritageapp/resources/Heritage/shi/WebAP P/345b05f7a2e83344b559a7618eedfdbb173.JPG
Thumbnail url:	http://www.environment.nsw.gov.au/maritimeheritageapp/resources/Heritage/shi/WebAP P/Thumb_test345b05f7a2e83344b559a7618eedfdbb173.JPG

SHI number 1390172 Study number Heritage Day 9

### Item name: Merrygoen Anglican Church (former)

Location: 32 Denman Street Merrygoen 2831

Warrumbungle



Caption:	Merrygoen Anglican Church (former), view looking north west
Copy right:	Warrumbungle Shire Council
Image by:	Peter Duggan
Image date:	07/12/2017
Image number:	
Image url:	http://www.environment.nsw.gov.au/maritimeheritageapp/resources/Heritage/shi/WebAP
	P/3454a7a5f2b9011477a8c3f35464091bae3.JPG
Thumbnail url:	http://www.environment.nsw.gov.au/maritimeheritageapp/resources/Heritage/shi/WebAP
	P/Thumb test3454a7a5f2b9011477a8c3f35464091bae3.JPG

SHI number 1390172 Study number Heritage Day 9

### Item name: Merrygoen Anglican Church (former)

Location: 32 Denman Street Merrygoen 2831

Warrumbungle



Caption:	Merrygoen Anglican Church- front view
Copy right:	B.J. Hickson
Image by:	B.J. Hickson
Image date:	30/11/2004
Image number:	
Image url:	http://www.environment.nsw.gov.au/maritimeheritageapp/resources/Heritage/shi/139/139
	0172b1.jpg
Thumbnail url:	http://www.environment.nsw.gov.au/maritimeheritageapp/resources/Heritage/shi/139/t_13
	90172b1.jpg



Caption:Merrygoen Anglican Church- Rear viewCopy right:B.J. HicksonImage by:B.J. Hickson

SHI number 1390172 Study number Heritage Day 9

Warrumbungle

### Item name: Merrygoen Anglican Church (former)

Location: 32 Denman Street Merrygoen 2831

Image date:	30/11/2004
Image number:	
Image url:	http://www.environment.nsw.gov.au/maritimeheritageapp/resour

Image url:	http://www.environment.nsw.gov.au/maritimeheritageapp/resources/Heritage/shi/139/139
	0172b2.jpg
Thumbnail url:	http://www.environment.nsw.gov.au/maritimeheritageapp/resources/Heritage/shi/139/t_13
	90172b2.jpg

#### Image:



Caption:Merrygoen Anglican Church- Front porchCopy right:B.J. HicksonImage by:B.J. HicksonImage date:30/11/2004Image number:Image url:Image url:http://www.environment.nsw.gov.au/maritimeheritageapp/resources/Heritage/shi/139/139<br/>0172b3.jpgThumbnail url:http://www.environment.nsw.gov.au/maritimeheritageapp/resources/Heritage/shi/139/t\_13<br/>90172b3.jpg

SHI number 1390172 Study number Heritage Day 9

### Item name: Merrygoen Anglican Church (former)

Location: 32 Denman Street Merrygoen 2831

Warrumbungle



Caption: Merrygoen Anglican Church- Gable end

1	
Copy right:	B.J. Hickson
Image by:	B.J. Hickson
Image date:	30/11/2004
Image number:	
Image url:	http://www.environment.nsw.gov.au/maritimeheritageapp/resources/Heritage/shi/139/139 0172b4.jpg
Thumbnail url:	http://www.environment.nsw.gov.au/maritimeheritageapp/resources/Heritage/shi/139/t_13 90172b4.jpg
T	

SHI number 1390172 Study number Heritage Day 9

### Item name: Merrygoen Anglican Church (former)

Location: 32 Denman Street Merrygoen 2831

Warrumbungle




Caption:	Merrygoen Anglican Church- Front doors
Copy right:	B.J. Hickson
Image by:	B.J. Hickson
Image date:	30/11/2004
Image number:	
Image url:	http://www.environment.nsw.gov.au/maritimeheritageapp/resources/Heritage/shi/139/139 0172b5.jpg
Thumbnail url:	http://www.environment.nsw.gov.au/maritimeheritageapp/resources/Heritage/shi/139/t_13 90172b5.jpg

SHI number 1390172 Study number Heritage Day 9

### Item name: Merrygoen Anglican Church (former)

Location: 32 Denman Street Merrygoen 2831

Warrumbungle



Caption:Merrygoen Anglican Church- Internal view.Copy right:B.J. HicksonImage by:B.J. HicksonImage date:30/11/2004Image number:Image url:Image url:http://www.environment.nsw.gov.au/maritimeheritageapp/resources/Heritage/shi/139/139<br/>0172b6.jpgThumbnail url:http://www.environment.nsw.gov.au/maritimeheritageapp/resources/Heritage/shi/139/t\_13<br/>90172b6.jpg

SHI number 1390172 Study number Heritage Day 9

### Item name: Merrygoen Anglican Church (former)

Location: 32 Denman Street Merrygoen 2831

Warrumbungle



Caption:	Merrygoen Anglican Church- Internal view
Copy right:	B.J. Hickson
Image by:	B.J. Hickson
Image date:	30/11/2004
Image number:	
Image url:	http://www.environment.nsw.gov.au/maritimeheritageapp/resources/Heritage/shi/139/139
Thumbnail url:	0172b7.jpg http://www.environment.nsw.gov.au/maritimeheritageapp/resources/Heritage/shi/139/t_13 90172b7.jpg



Caption: Merrygoen Anglican Church - Foundation Stone Copy right: Image by:

SHI number 1390172 Study number Heritage Day 9

Warrumbungle

### Item name: Merrygoen Anglican Church (former)

Location: 32 Denman Street Merrygoen 2831

Image date:	
Image number:	
Image url:	http://www.environment.nsw.gov.au/maritimeheritageapp/resources/Heritage/shi/139/139 0172b8.jpg
Thumbnail url:	http://www.environment.nsw.gov.au/maritimeheritageapp/resources/Heritage/shi/139/t_13 90172b8.jpg

SHI number 1390186 Study number Heritage Day 9

Item name: Merrygoen Railway Turntable and Ash Pit

Location:

Warrumbungle

uburb/nearest town:					
	Merrygoen 2831				
Local govt area: State:	e		Parish: Mendooran County: Napier		
Other/former names:					
Area/group/complex:			Group ID:		
Aboriginal area:					
Curtilage/boundary:					
Item type:	Built	Group: Transport - Rail	Category:		
Owner:					
Admin codes:		Code 2:	Code 3:		
Current use:	Not in use.				
Former uses:	Railway turntable.				
ssessed significance:	Local	Endo	orsed significance:		
significance:	The Merrygoen railway turntable and locomotive ash pit are significant remaining elements of railway infrastructure dating from a prosperous rail period in Merrygoen. The turntable is a cone roller race type				
Historical notes of provenance:	turntable of the Newcastle type. The railway reached the town in 1917 and by 1950s passenger services were provided by locomotive hauled Mudgee Mail or rail motors and rail cars, sometimes both in the same day. In 1974 passenger train operations ceased in the area.' (Byways of Steam, R. D. Lowe)				
	Notes by Wal Jenkins who worked at Merrygoen railway: 'By the 1950s, yard facilities at Merrygoen included a five ton gantry crane; a 20 ton cart weighbridge; a goods shed (30' x 15' wide) and a wheat silo, with a capacity of 90000 bushels. The crossing loop is 1407 feet long.				
	Steam locomotive service facilities included two 9" water columns at the Binnaway end of the platform, serving both main line and loop-line. In addition a short engine siding led off the main line at the Binnaway end, on the up side of the line. A coal stage, ash pit and a 60 foot diameter steel turntable, (still existing) along with a small timber barracks with laundry, were located or near this siding. The final turntable in use at Merrygoen was a cone roller race, Newcastle type, number 1647.				
	Mudgee-based crews wer	rains were rostered to work from Mudgee	vere loaded in the yards. In the 1930s, regular		
	Mechanical Engineer's O		comotive's Conference held in the Chief he first-ever use of four sets of two-car diesel njunction with the royal visit for that year.'		
		led for the demolition of the crew barrack	·S.		
Themes:	National theme 3. Economy	<b>State theme</b> Transport	Local theme		
	3. Economy	Transport			
Designer: N	NSW Dept of Railways				

Page 2 of 7

Item name:	Merrygoen Railway Turntable	e and Ash Pit	
Location:			Warrumbungle
Year started:	1920 Year comp	oleted:	Circa: No
Physical description:	60 foot Cone roller race, Newcastl concrete lined pit with a ring rail t	e type, number 1647. The turntable is fabric o the periphery.	eated from steel and is located in a
		o or from this all steel railway turntable. It si rees. It has been welded fixed for safety.	ts on a slight rise in the land
Physical condition level:		ocated nearby to the west of the turntable.	
Physical condition: Archaeological potential level:		rwise in very good condition.	
Archaeological potential Detail: Modification dates:			
	Where a place is described as a ruin possible the place should be able to	n there are no management strategies beyond deteriorate at its own natural rate.	d minimal interference. Where
Management:	Management category	Management name	
Further comments:			
Criteria a): [Historical significance]	The Merrygoen railway turntable a from a prosperous rail period in M	nd ash pit are significant remaining elemen errygoen.	ts of railway infrastructure dating
Criteria b): [Historical association			
significance]			
Criteria c): [Aesthetic/ Technical			
significance]			
Criteria d): [Social/Cultural significance]			
Criteria e): [Research significance]			
Criteria f): [Rarity]	The turntable and locomotive ash locomotives in the early to mid Tw	pit are rare surviving elements of railway in ventieth Century.	frastructure that serviced steam
Criteria g): [Representative]			

SHI number 1390186 Study number Heritage Day 9

### Item name: Merrygoen Railway Turntable and Ash Pit

### Location:

Warrumbungle

#### Intactness/Integrity:

References:	<b>Author</b> Wal Jenkins and R	.D. Lowe	<b>Title</b> Articles in 'Byways o	f Steam'		<b>Year</b> 1990
Studies:	Author Hickson & Camer Peter Duggan		ire Community Based H ngle Shire Community	0 2	<b>Number</b> Heritage Day 9 dy	<b>Year</b> 2004 2018
Parcels:	Parcel code	<b>Lot number</b> 4355	Section number	<b>Plan code</b> DP	<b>Plan number</b> 1217122	
	-31.82577			0	149.235758	
Location validity:				Spatial accuracy:		
Map name:			E 4 <sup>2</sup> ···	Map scale:	N	
AMG zone:	•		Easting:		Northing:	
Listing:	Name	-	<b>`itle</b> leritage study			ListingDate 08/09/2005
Data entry:	Data first entered:	07/12/2004	Data updated:	29/10/2018	Status	: Completed

SHI number 1390186 Study number Heritage Day 9

Item name: Merrygoen Railway Turntable and Ash Pit

Location:

Warrumbungle

#### Image:



Caption:	Merrygoen Railway Turntable
Copy right:	B.J. Hickson
Image by:	B.J. Hickson
Image date:	30/11/2004
Image number:	
Image url:	http://www.environment.nsw.gov.au/maritimeheritageapp/resources/Heritage/shi/139/139 0186b.jpg
Thumbnail url:	http://www.environment.nsw.gov.au/maritimeheritageapp/resources/Heritage/shi/139/t_13 90186b.jpg

SHI number 1390186 Study number Heritage Day 9

Item name: Merrygoen Railway Turntable and Ash Pit

Location:

Warrumbungle



Caption:	Merrygoen Railway Turntable, view looking west
Copy right:	Warrumbungle Shire Council
Image by:	Peter Duggan
Image date:	07/12/2017
Image number:	
Image url:	http://www.environment.nsw.gov.au/maritimeheritageapp/resources/Heritage/shi/WebAP
	P/345d4be677859be43ee89916e60360e59a3.JPG
Thumbnail url:	http://www.environment.nsw.gov.au/maritimeheritageapp/resources/Heritage/shi/WebAP P/Thumb_test345d4be677859be43ee89916e60360e59a3.JPG

SHI number 1390186 Study number Heritage Day 9

Item name: Merrygoen Railway Turntable and Ash Pit

Location:

Warrumbungle



Caption:	Merrygoen Railway Turntable, view looking south east
Copy right:	Warrumbungle Shire Council
Image by:	Peter Duggan
Image date:	07/12/2017
Image number:	
Image url:	http://www.environment.nsw.gov.au/maritimeheritageapp/resources/Heritage/shi/WebAP
Thumbnail url:	P/3453cc7c11cb34548a5bca827232cc440f9.JPG http://www.environment.nsw.gov.au/maritimeheritageapp/resources/Heritage/shi/WebAP P/Thumb_test3453cc7c11cb34548a5bca827232cc440f9.JPG

SHI number 1390186 Study number Heritage Day 9

Item name: Merrygoen Railway Turntable and Ash Pit

Location:

Warrumbungle



Caption:	Locomotive ash pit, located to the west of the turntable
Copy right:	Warrumbungle Shire Council
Image by:	Peter Duggan
Image date:	07/12/2017
Image number:	
Image url:	http://www.environment.nsw.gov.au/maritimeheritageapp/resources/Heritage/shi/WebAP
	P/3450b6c4a4f0ba14008b5e7176ed277d444.JPG
Thumbnail url:	http://www.environment.nsw.gov.au/maritimeheritageapp/resources/Heritage/shi/WebAP
	P/Thumb_test3450b6c4a4f0ba14008b5e7176ed277d444.JPG

Date: 30/10/2018 Full report
This report was produced using the State Heritage Inventory application provided by the Heritage Division, Office of Environment and Heritage

SHI number 1390185 Study number Heritage Day 9

Warrumbungle

### Item name: Merrygoen Railway Water Tanks

Location: Denman Street Merrygoen 2831

Address:	Denman Street		Planning: Northern	
Suburb/nearest town:	Merrygoen 2831			
Local govt area: State: Other/former names:			Parish: Mendooran County: Napier	
Area/group/complex:	Merrygoen railway group		<b>Group ID:</b> 1391107	
Aboriginal area:				
Curtilage/boundary:				
Item type:	Built	Group: Transport - Rail	Category: Railway Water Tower/ Tank	
Owner:				
Admin codes:		Code 2:	Code 3:	
Current use:	Water supply for village of Me	rrygoen		
Former uses:	Water supply for Steam Trains			
Assessed significance:	Local		Endorsed significance:	
	The Merrygoen Railway Water Tanks are a significant remaining element of the infrastructure that serviced steam locomotives in the early to mid Twentieth Century, which also went on to provide a much needed water supply for the village. They are a visual icon of the importance of rail in the story of Merrygoen and help to define the character of the village.			

SHI number 1390185 Study number Heritage Day 9

#### Item name: Merrygoen Railway Water Tanks

Location: Denman Street Merrygoen 2831

Warrumbungle

Historical notes Notes by Wal Jenkins in Byways of Steam:

of provenance: 'Merrygoen was a watering station for all steam trains, with the water being pumped from the Castlereagh River, about 6 miles distant. The large holding tank (still standing) was located at the rear of the station and sat on steel piles 20 or more feet above the ground. The tank held 20,000 galons and from its height pressure was provided to allow water to flow to water columns (one still stands) along side the main rail line where the locomotives were watered. A pumper was provided by the Railways and it was his job to travel the six miles to the pump house when required to start up the Tangye Oil engine and get the water flowing. An ash pit was also located at the site where the engines stopped allowing the fire man to get beneath the loco to rake out the ashes. The 'pumper' would check the ash pit each day , and if ashes were there, he would remove them by shovelling them to a heap alongside the track. On very hot days, we (the rail workers) occasionally swam in the overhead tank with the water reaching to the chin level. The only access to the tank was by means of a vertical iron ladder and if you were afraid of heights it was better to stay on the ground and sweat. If a person was lucky enough to get a lift to the river he could really enjoy himself as the sand on the banks was similar to that on the beaches of Sydney.'

Continuing from pp 6. R. D.Lowe.

'The railway reached the town in 1917 and by the 1950s passenger services were provided by locomotive hauled Mudgee Mail or rail motors and rail cars, sometimes both in the same day. In 1974 passenger train operations ceased in the area.'

J.S. Galstonbury:

By the 1950s and 1960s the 32 class as well as the 30 class tender engines worked most of the trains in the Mudgee, Merrygoen and Binnaway areas of the state.

Notes by Wal Jenkins who worked at Merrygoen railway: 'By the 1950s, yard facilities at Merrygoen included a five ton gantry crane, a 20 ton cart weigh bridge, a goods shed (30' x 15' wide) and a wheat silo, with a capacity of 90000 bushels. The crossing loop is 1407 feet long.

Steam locomotive service facilities included two 9" water columns at the Binnaway end of the platform, serving both main line and loop line. In addition a short engine siding led off the main line at the Binnaway end, on the up side of the line. A coal stage, ash pit and a 60 foot diameter steel turntable, (still existing) along with a small timber barracks with laundry, were located near this siding. The final turntable in use at Merrygoen was a cone roller race, Newcastle type, number 1647.

Merrygoen barracks (no longer standing) were used during wheat and stock seasons. Both Dubbo and Mudgee-based crews went to the barracks there whilst their on trains were loaded in the yards. In the 1930s, regular goods and special stock trains were rostered to work from Mudgee to Merrygoen and return (with 23 class engines) with the crews using the local barracks.

Merrygoen came to a form of prominence in 1954 when, at the Locomotives Conference held in the Chief Mechanical Engineer's Office in Redfern, attention was drawn to the first-ever use of four sets of two-car diesel units (600/700 class) coupled. They ran through Merrygoen in conjunction with the royal visit for that year.

In 1977 tenders were called for the demolition of the crew barracks.'

Themes:	National theme 3. Economy	State theme Transport	Local theme
	4. Settlement	Towns, suburbs and villages	
Designer 1	Design Office NSW Department of Paily	101/0	

Designer: Design Office, NSW Department of Railways

Builder: Perway Shop, Newcastle

Year started:

Year completed: 1926

Circa: Yes

SHI number 1390185 Study number Heritage Day 9

Item name:	Merrygoen Railway Water Tanks						
Location:	Denman Street Merrygoen 2831	Warrumbungle					
Physical description:	A pair of steel railway tanks, each on steel tank stands, near the banks of a creek. The water is from the Beni Crossing on the Castlereagh River. The tanks have been built at slightly different of the two is supported on steel stanchions that extend to the ground, cross braced with steel, the centres, and set on concrete pads. It was made by 'Perway Shop Newcastle 1924.' This ta 7 metres square.	ent times. The larger with tension rings at					
	The other tank is also supported on steel stanchions, but these are in turn supported on tall concrete piers. This was probably because of potential river flooding. It was made by 'Perway Shop Newcastle 1921.' This tank is approximately 6 metres square. The tanks stand approximately 10 metres above the ground, and are approximately 2.5 metres high.						
Physical condition	500 metes away to the west stands the former timber water tower stand of the village, origina 1917, now without its water tank.	Ily installed in					
level:							
Physical condition: Archaeological potential level:							
Archaeological potential Detail: Modification dates:							
Recommended management:	Continue to maintain.						
Management:	Management category Management name						
Further comments:	Rail water tanks still used for village supply.						
Criteria a): [Historical significance]	The Merrygoen Railway Water Tanks are a significant remaining element of the infrastructur steam locomotives in the early to mid Twentieth Century, which also went on to provide a mu supply for the village						
Criteria b): [Historical association significance]							
Criteria c): [Aesthetic/ Technical significance]	They are a visual icon of the importance of rail in the story of Merrygoen and help to define to village.	he character of the					
Criteria d): [Social/Cultural significance]							
Criteria e): [Research significance]							

SHI number 1390185 Study number Heritage Day 9

Item name:	Merrygoen Rail	lway Water Tai	nks			
Location:	Denman Street N	Merrygoen 2831			Warrur	nbungle
Criteria f): [Rarity]						
Criteria g): [Representative]	The Merrygoen ra steam locomotive	-	s are representative of the V.	type of railway infra	structure installed to	service
Intactness/Integrity:						
References:	Author Wal Jenkins and F	R.D.Lowe	<b>Title</b> Articles in 'Byways	of Steam'		<b>Year</b> 1990
Studies:	Author Hickson & Came Peter Duggan		Shire Community Based I bungle Shire Community	• •	<b>Number</b> Heritage Day 9 ły	<b>Year</b> 9 2004 2018
Parcels:	Parcel code	<b>Lot number</b> 4355	Section number	<b>Plan code</b> DP	<b>Plan number</b> 1217122	
Latitude:	-31.826666			Longitude:	149.232309	
Location validity:				Spatial accuracy:		
Map name:				Map scale:		
AMG zone:			Easting:		Northing:	
Listing:	Name		<b>Title</b> Heritage study		Number	<b>ListingDate</b> 08/09/2005
Data entry:	Data first entered:	07/12/2004	Data updated:	29/10/2018	Status	: Completed

SHI number 1390185 Study number Heritage Day 9

### Item name: Merrygoen Railway Water Tanks

Location: Denman Street Merrygoen 2831

Warrumbungle

#### Image:



Caption:	Merrygoen Railway Water Tanks
Copy right:	B.J. Hickson
Image by:	B.J. Hickson
Image date:	30/11/2004
Image number:	
Image url:	http://www.environment.nsw.gov.au/maritimeheritageapp/resources/Heritage/shi/139/139 0185b.jpg
Thumbnail url:	http://www.environment.nsw.gov.au/maritimeheritageapp/resources/Heritage/shi/139/t_13 90185b.jpg
Imaga	

SHI number 1390185 Study number Heritage Day 9

### Item name: Merrygoen Railway Water Tanks

Location: Denman Street Merrygoen 2831

Warrumbungle




Caption:	Merrygoen Railway Water Tanks, view looking south		
Copy right:	Warrumbungle Shire Council		
Image by:	Peter Duggan		
Image date:	07/12/2017		
Image number:			
Image url:	http://www.environment.nsw.gov.au/maritimeheritageapp/resources/Heritage/shi/WebAP		
	P/34531bc05d9d5fe4418afed551bf66ab010.JPG		
Thumbnail url:	http://www.environment.nsw.gov.au/maritimeheritageapp/resources/Heritage/shi/WebAP		
	P/Thumb_test34531bc05d9d5fe4418afed551bf66ab010.JPG		

SHI number 1390185 Study number Heritage Day 9

#### Item name: Merrygoen Railway Water Tanks

Location: Denman Street Merrygoen 2831

Warrumbungle



Caption:	Merrygoen Railway Water Tanks, view looking south east				
Copy right:	Warrumbungle Shire Council				
Image by:	Peter Duggan				
Image date:	: 07/12/2017				
Image number:					
Image url:	Image url: http://www.environment.nsw.gov.au/maritimeheritageapp/resources/Heritage/shi/Wel P/3451312a5e49bf34a11bbc036f5766048ff.JPG				

Thumbnail url: http://www.environment.nsw.gov.au/maritimeheritageapp/resources/Heritage/shi/WebAP P/Thumb\_test3451312a5e49bf34a11bbc036f5766048ff.JPG

SHI number 1390188 Study number Heritage Day 9

### Item name: Merrygoen Water Supply Pump and Housing

Location:				Warrumbungle
Address:			Planning:	Northern
Suburb/nearest town:	Merrygoen 2831			
Local govt area:	-			Mendooran
State: Other/former names:	NSW		County:	Napier
Area/group/complex:			Group	) ID:
Aboriginal area:				
Curtilage/boundary:				
Item type:	Built	Group: Utilities - Water	Category: Wate	r Pump House/Pumping Station
Owner:				
Admin codes:		Code 2:	Code 3:	
Current use:	Water supply for village of Mer	rygoen		
Former uses:	Railway Water Supply Pump an	d Housing		
Assessed significance:	Local	End	lorsed significance:	
significance: Historical notes	An important public utility as water supply system, formerly for the railway steam engines, and latterly for the village of Merygoen. Includes significant moveable heritage of oil fired water pump. Setting of pump houses by river side very picturesque and isolated. Former popular swimming spot. Notes by Wal Jenkins From Byways of Steam, Eveleigh Press p 21 'Merrygoen was a watering station for all steam trains, with the water being pumped from the Castlereagh River, about 6 miles distant. The large holding tank (still standing) was located at the rear of the station and sat on steel piles 20 or more feet above the ground. The tank held 20,000 gallons and from its height pressure was provided to allow water to flow to water columns (one still stands) along side the main rail line where the locomotives were watered. A pumper was provided by the Railways and it was his job to travel the six miles to the pump house when required to start up the Tangye Oil engine and get the water flowing. An ash pit was also located at the site where the engines stopped allowing the fire man to get beneath the loco to rake out the ashes. The 'pumper' would check the ash pit each day, and if ashes were there, he would remove them by shovelling them to a heap alongside the track. On very hot days, we (the rail workers) occasionally swam in the overhead tank with the water reaching to the chin level. The only access to the tank was by means of a vertical iron ladder and if you were afraid of heights it was better to stay on the ground and sweat. If a person was lucky enough to get a lift to the river he could really enjoy himself as the sand on the banks was similar to that on the beaches of Sydney.'			
Themes:	National theme 3. Economy	<b>State theme</b> Transport	Local	theme
	4. Settlement	Towns, suburbs and vi	llages	
	8. Culture	Sport Sport	0	ning place
Designer:	NSW Dept of Railways			
Builder:	NSW Dept of Railways			
Year started:	1917 Year con	npleted:		Circa: No

#### TT7 **C1** • • 1

SHI number 1390188 Study number Heritage Day 9

Item name:	Merrygoen Water Supply Pun	np and Housing	
Location:			Warrumbungle
hysical description:	Castlereagh river near the Beni Cr and each entirely clad in corrugate other 6 x 6 metres square on plan.	, and the present Merrygoen village water pump, ossing in two small sheds. Each shed is timber fir ed iron. The sheds are unlined. One is approxima One has a timber vented gable end. Windows ar on that the floors have been inundated a number	amed with gable ended roofs tely 5 x 5 metres square, the e timber framed casements.
	The river crossing has been used s replaced in concrete in the last dec	ince early settlement. There was an earlier timbe cade.	r bridge built in the 1870, an
	shed, that is no longer used, has th	ade in Birmingham, TANGYE model 8671. The le name: Dalgetty, Co Ltd, machinery Merchants ern Cross a Diesel engine no 28229, made in Too	, Mining and Engineering,
	supply.	ised timber platform containing the switchboard	for the present electrical
Physical condition level:			
Physical condition:	Both in poor condition with most a roof cladding needed.	glass broken, gutters corroded, downpipes broke	n, and refixing of wall and
Archaeological potential level:			
Archaeological potential Detail: Modification dates:			
	<ul><li>Continue to maintain.</li><li>The curtilage or setting of this site 20 metres around them.</li></ul>	e shall be taken as being the pump house building	gs as described and an area o
Management:	Management category	Management name	
urther comments:			
Criteria a): [Historical significance]	The Merrygoen Water Supply Pun the needs of steam locomotives in	np is one remaining element of the extensive infr the early to mid 20th century.	astructure installed to service
Criteria b): [Historical association significance]			
Criteria c): [Aesthetic/ Technical significance]			
Criteria d): [Social/Cultural significance]			

Page 2 of 8

Item name:	Merrygoen Water Supply Pump and Housing							
Location:					Warru	mbungle		
Criteria e): [Research significance]		The supply pump has the ability to demonstrate the types of infrastructure necessary to support the operation of he railway system used throughout NSW in the early to mid 20th century.						
Criteria f): [Rarity]	The Merrygoen W	ater Supply Pun	np and housing has a high	level of local signification	nce in this respect			
Criteria g): [Representative]								
Intactness/Integrity:								
References:	<b>Author</b> Wal Jenkins and R.	D.Lowe	<b>Title</b> Articles in 'Byways o	of Steam'		<b>Year</b> 1990		
Studies:	Author Hickson & Camero Peter Duggan		Shire Community Based I bungle Shire Community		<b>Number</b> Heritage Day	<b>Year</b> 9 2004 2018		
Parcels:	Parcel code	Lot number	Section number	Plan code	Plan number			
Latitude:	-31.805801			Longitude: 14	9.200354			
Location validity:				Spatial accuracy:				
Map name:				Map scale:				
AMG zone:			Easting:		Northing:			
Listing:	Name		Title Heritage study		Number	<b>ListingDate</b> 08/09/2005		
Data entry:	Data first entered:	07/12/2004	Data updated:	26/10/2018	Statu	s: Completed		

SHI number 1390188 Study number Heritage Day 9

Item name: Merrygoen Water Supply Pump and Housing

Location:

Warrumbungle

#### Image:



Caption:	Merrygoen Water Supply Pump and Housing- shed near Beni crossing
Copy right:	B.J. Hickson
Image by:	B.J. Hickson
Image date:	30/11/2004
Image number:	
Image url:	http://www.environment.nsw.gov.au/maritimeheritageapp/resources/Heritage/shi/139/139 0188b1.jpg
Thumbnail url:	http://www.environment.nsw.gov.au/maritimeheritageapp/resources/Heritage/shi/139/t_13 90188b1.jpg
Image:	

 Date:
 28/10/2018
 Full report

 This report was produced using the State Heritage Inventory application provided by the Heritage Division, Office of Environment and Heritage

SHI number 1390188 Study number Heritage Day 9

Item name: Merrygoen Water Supply Pump and Housing

Location:

Warrumbungle



0188b2.jpg

90188b2.jpg

 Caption:
 Merrygoen Water Supply Pump and Housing area with view towards the pump shed from across Beni Crossing.

 Copy right:
 B.J. Hickson

 Image by:
 B.J. Hickson

 Image date:
 30/11/2004

 Image url:
 http://www.environment.nsw.gov.au/maritimeheritageapp/resources/Heritage/shi/139/139

Thumbnail url: http://www.environment.nsw.gov.au/maritimeheritageapp/resources/Heritage/shi/139/t\_13

SHI number 1390188 Study number Heritage Day 9

Page 6 of 8

Item name: Merrygoen Water Supply Pump and Housing

#### Location:

Warrumbungle



Caption:Merrygoen Water Supply Pump and Housing- old water supply pump for Merrygoen.Copy right:B.J. HicksonImage by:B.J. HicksonImage date:30/11/2004Image number:Image url:Image url:http://www.environment.nsw.gov.au/maritimeheritageapp/resources/Heritage/shi/139/139<br/>0188b3.jpgThumbnail url:http://www.environment.nsw.gov.au/maritimeheritageapp/resources/Heritage/shi/139/t\_13<br/>90188b3.jpg

SHI number 1390188 Study number Heritage Day 9

Item name: Merrygoen Water Supply Pump and Housing

Location:

Warrumbungle



Caption:	Merrygoen Water Supply Pump and Housing, view looking south east				
Copy right:	Warrumbungle Shire Council				
Image by:	Peter Duggan				
Image date:	07/12/2017				
Image number:					
Image url:	http://www.environment.nsw.gov.au/maritimeheritageapp/resources/Heritage/shi/WebAP				
	P/345c6447ecd677d4dea8108a858105d6079.JPG				
Thumbnail url:	http://www.environment.nsw.gov.au/maritimeheritageapp/resources/Heritage/shi/WebAP				
	P/Thumb test345c6447ecd677d4dea8108a858105d6079.JPG				

SHI number 1390188 Study number Heritage Day 9

### Item name: Merrygoen Water Supply Pump and Housing

Location:

Warrumbungle



Caption:	: Merrygoen Water Supply Pump and Housing, north west elevation					
Copy right:	Warrumbungle Shire Council					
Image by:	Peter Duggan					
Image date:	07/12/2017					
Image number:						
Image url:	http://www.environment.nsw.gov.au/maritimeheritageapp/resources/Heritage/shi/WebAP					
	P/345de171efedfc64dc5afcfa0c824ef5be8.JPG					
TI I I I	http://www.opvirenment.pow.gov.ov/maritimeharitegeenp/resources/leritege/abi/MahAD					

Thumbnail url: http://www.environment.nsw.gov.au/maritimeheritageapp/resources/Heritage/shi/WebAP P/Thumb\_test345de171efedfc64dc5afcfa0c824ef5be8.JPG

SHI number 1390118 Study number day

Warrumbungle

### Item name: Monte Sant Angelo - Former Catholic Church

Location: 52-58 Tucklan Street Dunedoo 2844

Address:	52-58 Tucklan Street		Planning: Northern	
uburb/nearest town:	Dunedoo 2844			
Local govt area:	-		Parish: Bolaro	
State: Dther/former names:	NSW		County: Lincoln	
Area/group/complex:			Group ID:	
Aboriginal area:	Wiradiuri			
Curtilage/boundary:	() Hudgull			
Item type:	Built	Group: Religion	Category: Church	
Owner:	Duit	Group, Rengion		
Admin codes:		Code 2:	Code 3:	
Current use:	School Hall			
	Catholic Church			
Assessed significance:			Endorsed significance:	
0		medoo that has remained relevar	nt through change of use. Simple in style yet	
			Street. Important spiritual and educational influence	
	When Dunedoo was known as Redbank, Roman Catholic Church services were held at the Redbank Hotel, situated near the present hospital, at Granny Johnstone's near the railway station, and at Rosedale, the property of Herbert and Margaret Nott. At the time Redbank, later known as Dunedoo, was situated in the church parish of Gulgong which had been established in 1889. The northern mass centres of the Gulgong parish were Uarbry, Leadville, Cainbil, Birriwa, Tallawang, Cobbora, Elong and Dunedoo. The coming of the railway to the town of Dunedoo caused rapid growth so the move for a Roman Catholic			
	The coming of the railway to Church building was mooted was purchased from William Bathurst, Dr. Dunn laid the fe	the town of Dunedoo caused ra , and a committee of locals was and Harry Albatross Patrick for	pid growth so the move for a Roman Catholic formed. When sufficient funds had been raised land the sum of twenty one pounds. The Bishop of Church early in October 1911. This was the first	
	The coming of the railway to Church building was mooted was purchased from William Bathurst, Dr. Dunn laid the fe time that this new town had b The Mudgee Guardian for Fe stating that a further one hun hundred and thirty pounds. A have been traced to date as to is an entry for 4th February, O'Donnell at the Dunedoo Re completed in 1915. Charlie C	the town of Dunedoo caused ra , and a committee of locals was and Harry Albatross Patrick for oundation stone for the Catholic been honoured by a visit from a ebruary 1912 reported upon a me dred pounds had been added to the also the bricks were under manu to when the Church was completed 1915, where a Joseph Henry Tay coman Catholic Church. So it app	pid growth so the move for a Roman Catholic formed. When sufficient funds had been raised land the sum of twenty one pounds. The Bishop of Church early in October 1911. This was the first Bishop. eeting held by the Catholic New Church Committee the building fund against an estimated cost of four factured and some were already baked. No records ed, However, in the Gulgong Marriage Register the ylor and Grace Lamont were married by Father bears that the Church had been partially or fully one responsible for the construction of several	
ΤΙ	The coming of the railway to Church building was mooted was purchased from William Bathurst, Dr. Dunn laid the fe time that this new town had to The Mudgee Guardian for Fe stating that a further one hun hundred and thirty pounds. A have been traced to date as to is an entry for 4th February, O'Donnell at the Dunedoo Re completed in 1915. Charlie C buildings in Dunedoo is give In 1922 Dunedoo was establi (information for the above ar written by Joan New, Theres	the town of Dunedoo caused ra , and a committee of locals was and Harry Albatross Patrick for oundation stone for the Catholic been honoured by a visit from a ebruary 1912 reported upon a me dred pounds had been added to the also the bricks were under manu to when the Church was completed 1915, where a Joseph Henry Tay oman Catholic Church. So it app Craft, a well known identity, and n the credit for having construct ished as the Parish of 'Monte Sai ticle was extracted from the boos e Patterson and Anne Reilly-199	pid growth so the move for a Roman Catholic formed. When sufficient funds had been raised land the sum of twenty one pounds. The Bishop of Church early in October 1911. This was the first Bishop. eeting held by the Catholic New Church Committee the building fund against an estimated cost of four factured and some were already baked. No records ed, However, in the Gulgong Marriage Register the ylor and Grace Lamont were married by Father bears that the Church had been partially or fully one responsible for the construction of several ed the Church. Int Anglo', the name taken by the Church. oklet, 'St. Michael's Parish Story' compiled and 06.)	
Themes:	The coming of the railway to Church building was mooted was purchased from William Bathurst, Dr. Dunn laid the fe time that this new town had to The Mudgee Guardian for Fe stating that a further one hun hundred and thirty pounds. A have been traced to date as to is an entry for 4th February, O'Donnell at the Dunedoo Re completed in 1915. Charlie C buildings in Dunedoo is give In 1922 Dunedoo was establi (information for the above ar	the town of Dunedoo caused ra , and a committee of locals was and Harry Albatross Patrick for oundation stone for the Catholic been honoured by a visit from a ebruary 1912 reported upon a me dred pounds had been added to the los the bricks were under manu to when the Church was completed 1915, where a Joseph Henry Tay oman Catholic Church. So it app Craft, a well known identity, and n the credit for having construct ished as the Parish of 'Monte Sai ticle was extracted from the boo	pid growth so the move for a Roman Catholic formed. When sufficient funds had been raised land the sum of twenty one pounds. The Bishop of Church early in October 1911. This was the first Bishop. eeting held by the Catholic New Church Committee the building fund against an estimated cost of four factured and some were already baked. No records ed, However, in the Gulgong Marriage Register the ylor and Grace Lamont were married by Father bears that the Church had been partially or fully one responsible for the construction of several ed the Church.	
Themes:	The coming of the railway to Church building was mooted was purchased from William Bathurst, Dr. Dunn laid the for time that this new town had b The Mudgee Guardian for Fe stating that a further one hun hundred and thirty pounds. A have been traced to date as to is an entry for 4th February, O'Donnell at the Dunedoo Ro completed in 1915. Charlie C buildings in Dunedoo is give In 1922 Dunedoo was establi (information for the above ar written by Joan New, Theres <b>National theme</b>	the town of Dunedoo caused ra , and a committee of locals was and Harry Albatross Patrick for oundation stone for the Catholic been honoured by a visit from a ebruary 1912 reported upon a me dred pounds had been added to t ulso the bricks were under manu o when the Church was complete 1915, where a Joseph Henry Tay oman Catholic Church. So it app Craft, a well known identity, and n the credit for having construct ished as the Parish of 'Monte Sai ticle was extracted from the boo e Patterson and Anne Reilly-199 <b>State theme</b>	pid growth so the move for a Roman Catholic formed. When sufficient funds had been raised land the sum of twenty one pounds. The Bishop of Church early in October 1911. This was the first Bishop. eeting held by the Catholic New Church Committee the building fund against an estimated cost of four factured and some were already baked. No records ed, However, in the Gulgong Marriage Register the ylor and Grace Lamont were married by Father bears that the Church had been partially or fully one responsible for the construction of several ed the Church. Int Anglo', the name taken by the Church. oklet, 'St. Michael's Parish Story' compiled and 06.)	
Themes: Designer:	The coming of the railway to Church building was mooted was purchased from William Bathurst, Dr. Dunn laid the fe time that this new town had b The Mudgee Guardian for Fe stating that a further one hun hundred and thirty pounds. A have been traced to date as to is an entry for 4th February, O'Donnell at the Dunedoo Re completed in 1915. Charlie C buildings in Dunedoo is give In 1922 Dunedoo was establi (information for the above ar written by Joan New, Theres <b>National theme</b> 8. Culture	the town of Dunedoo caused ra , and a committee of locals was and Harry Albatross Patrick for oundation stone for the Catholic been honoured by a visit from a ebruary 1912 reported upon a me dred pounds had been added to the also the bricks were under manu to when the Church was completed 1915, where a Joseph Henry Tay oman Catholic Church. So it app Craft, a well known identity, and n the credit for having construct ished as the Parish of 'Monte Sai ticle was extracted from the boos e Patterson and Anne Reilly-1995 <b>State theme</b> Religion	pid growth so the move for a Roman Catholic formed. When sufficient funds had been raised lan the sum of twenty one pounds. The Bishop of Church early in October 1911. This was the first Bishop. eeting held by the Catholic New Church Committee the building fund against an estimated cost of four factured and some were already baked. No records ed, However, in the Gulgong Marriage Register the ylor and Grace Lamont were married by Father bears that the Church had been partially or fully one responsible for the construction of several ed the Church. Int Anglo', the name taken by the Church. oklet, 'St. Michael's Parish Story' compiled and 06.)	

Warrumbungle

### Item name: Monte Sant Angelo - Former Catholic Church

Location: 52-58 Tucklan Street Dunedoo 2844

Year started:	1911	Year completed:	1915	Circa: No
Physical description:	Gothic style co gable has a cro with a gothic a each side. The glass panes ab side of the chu At the rear is a indicated that i Inside the chu block work. The ceiling als top of the wall	buntry church with a high p bass set into the front wall and arch is flanked each side wir y contain a large casements ove. The heads of the wind- arch is render finished. The a door that once led to the sa it has been built in stages. In the has a Mansard style roo so has metal roses which no s is a top plate, or cornice, or	itched corrugate d another cross th a timber fram s ash in obscure ows are tuck-po side walls have acristy. At the re f in pressed men w accommodat with the regular	a 1911. Its construction is of face brick and it is a typical ed iron roof and a decorative gable facing the street. The forming a finial at the apex of the roof. A central door hed gothic arched window. Similar windows are down e glass and small highlight windows in four, coloured binted and the head over the entry door is similar. One attached brick buttresses which step out down the wall. ear of the church the colour of the brickwork changes tal and the walls are rendered and lined to imitate ashlar e the position of the ceiling fans. A feature around the rout-outs in the shape of crosses. The small church is wide primary school
Physical condition level:	now used as a	function room and theatre f		or s primary sentor.
Physical condition: Archaeological potential level:	Good			
Archaeological potential Detail: Modification dates:	Covered porch	and disabled access ramp	and stairs addec	1 c.2010s.
-			hall be taken as	being the place as described and an area of 10 metres
Management:		category	Manag	ement name
Further comments:				
Criteria a): [Historical significance]				
Criteria b): [Historical association significance]				
Criteria c): [Aesthetic/ Technical significance]	Mont Sant Ang	gelo is a modest example of	a Federation pe	eriod Gothic style church building.
Criteria d):	It was develop			ts the aspirations of the Catholic community of

	Item name:	Monte Sant Angelo - Former Catholic Church					
	Location:	52-58 Tucklan Str	52-58 Tucklan Street Dunedoo 2844				
l	Criteria e): [Research significance]						
	Criteria f): [Rarity]						
	Criteria g): [Representative]	Monte Sant Angel	o is representativ	e of churches built in the	early Twentieth Cer	ntury.	
I	ntactness/Integrity:						
	References:	Roy Cameron	e Patterson, Anne	Title Former Catholic Chu Re St Michael's Parish S			<b>Year</b> 2004 1996
	Studies:	Author Hickson & Camer Peter Duggan		Shire Community Based I bungle Shire Community		<b>Number</b> day dy	<b>Year</b> 2004 2018
	Parcels:	Parcel code	<b>Lot number</b> 10	Section number	Plan code	<b>Plan number</b> 1111384	
	Latitude:	-32.020027			Longitude:	149.393721	
	Location validity:				Spatial accuracy:		
	Map name:				Map scale:		
	AMG zone:			Easting:		Northing:	
	Listing:	Name		Title Heritage study		Number	<b>ListingDate</b> 08/09/2005
	Data entry:	Data first entered:	19/10/2004	Data updated:	19/10/2018	Statu	s: Completed

SHI number 1390118 Study number day

### Item name: Monte Sant Angelo - Former Catholic Church

Location: 52-58 Tucklan Street Dunedoo 2844

Warrumbungle

#### Image:



Mount Sant Angelo - former Catholic church and now a school hall and theatre for St.
Michael's school - Dunedoo.
B.J. Hcikson
B.J. Hickson
22/09/2004
http://www.environment.nsw.gov.au/maritimeheritageapp/resources/Heritage/shi/139/139
0118b1.jpg
http://www.environment.nsw.gov.au/maritimeheritageapp/resources/Heritage/shi/139/t_13
90118b1.jpg



Caption:Side view of former church taken from the bak yard of the convent.Copy right:B.J. HicksonImage by:B.J. HicksonImage date:22/09/2004

Warrumbungle

### Item name: Monte Sant Angelo - Former Catholic Church

Location: 52-58 Tucklan Street Dunedoo 2844

#### Image number:

8	
Image url:	http://www.environment.nsw.gov.au/maritimeheritageapp/resources/Heritage/shi/139/139
	0118b2.jpg
Thumbnail url:	http://www.environment.nsw.gov.au/maritimeheritageapp/resources/Heritage/shi/139/t_13
	90118b2.jpg



Caption:	Internal view of window in the former Church.
Copy right:	B.J. Hickson
Image by:	B.J. Hickson
Image date:	22/09/2004
Image number:	
Image url:	http://www.environment.nsw.gov.au/maritimeheritageapp/resources/Heritage/shi/139/139 0118b3.jpg
Thumbnail url:	http://www.environment.nsw.gov.au/maritimeheritageapp/resources/Heritage/shi/139/t_13 90118b3.jpg
Image:	

SHI number 1390118 Study number day

### Item name: Monte Sant Angelo - Former Catholic Church

Location: 52-58 Tucklan Street Dunedoo 2844

Warrumbungle



Caption:	Monte Sant Angelo - Former Catholic Church, north elevation
Copy right:	Warrumbungle Shire Council
Image by:	Peter Duggan
Image date:	18/10/2016
Image number:	
Image url:	http://www.environment.nsw.gov.au/maritimeheritageapp/resources/Heritage/shi/WebAP
	P/345ffee3fa4466a426da1a96b7fffb20d3c.JPG
Thumbnail url:	http://www.environment.nsw.gov.au/maritimeheritageapp/resources/Heritage/shi/WebAP P/Thumb_test345ffee3fa4466a426da1a96b7fffb20d3c.JPG

SHI number 1390138 Study number Heritage Day 5

Page 1 of 9

Warrumbungle

### Item name: Moreton Bay Private Graves

Location: 13374 Golden Highway Leadville 2831

Address:	13374 Golden Highway			Planning:	Northern
Suburb/nearest town:	Leadville 2831				
Local govt area: State: Other/former names:	U			Parish: County:	Bowman Bligh
Area/group/complex:				Group	ID:
Aboriginal area:	Gamilaroi				
Curtilage/boundary:					
Item type:	Landscape C	Group:	Cemeteries and Burial Sites	Category: Isolate	ed Grave/Burial Site
Owner:					
Admin codes:	(	Code 2:		Code 3:	
Current use:	Private cemetery				
Former uses:	Private Cemetery				
Assessed significance:	Local		Endorsed s	ignificance:	
	This place is historically significant locally because it demonstrates a long history of pastoralism in the area prior to the establishment of towns and public cemeteries. It includes an interesting grave stone of an emancipated convict, William Waterford, who went on to be a successful station manager and owner. Another grave is that of war hero Hon. Brigadier Maurice Alfred Fergusson who purchased the property in 1949 and was laid to rest here in 1975.				

SHI number 1390138 Study number Heritage Day 5

#### Item name: Moreton Bay Private Graves

Location: 13374 Golden Highway Leadville 2831

Warrumbungle

Historical notes There are six memorials or headstones in this grave yard. The oldest headstone was relocated here. It is probably of provenance: the headstone of two children 'Elizabeth' and 'Mary', daughters of James and Catherine Campbell, (According to Birth records the birth of Mary Campbell, daughter to James and Catherine was registered at Cassilis in 1867 and she died that same year. Elizabeth Campbell was born in the year before 1866 and she also died within the year, in 1866. James and Catherine Campbell were married at Cassilis in 1865. Another child William was born to them in 1868) The name Campbell is the namesakes of the paddock in which the graves are located.

William Waterford's marble headstone was crafted by D. B.Acton of Mudgee. William was an emancipated convict who worked for the Bowman family at Merotherie and other properties before taking up Moreton Bay. He died 17th November 1876 aged 76. The headstone was erected by his son Hugh James Waterford whose initials are written across the base of the stone.

The four other memorials are of the Fergusson family including: Brigadier Maurice Alfred Fergusson. The history of Maurice Alfred Furgusson as compiled by J. B.Hopley in the Australian Dictionary of Biography:

'FERGUSSON, MAURICE ALFRED (1895-1975), army officer and grazier, was born on 5 December, 1895 at Caulfield, Melbourne, third son of Ernest Fairchild Fergusson, a bank manager from Mauritius, and his Victorian-born wife Alfritha Elizabeth, nee Turner. Educated at University High School, Maurice worked as a jackeroo and completed compulsory military training before enlisting in the Australian Imperial Force on 24 August 1914. He sailed for Egypt in October as a gunner in the 1st Field Artillery Brigade, was promoted bombardier in March 1915 and landed at Gallipoli on 25 April. While recovering from a bullet-wound, he developed enteric fever and was hospitalized in England from September.

In July 1916 Fergusson was sent to the Western Front and joined the 10th F.A.B. next month. Six feet (183 cm) tall and weighing 13 stone 4lb. (84 kg), he was commissioned in December and promoted lieutenant in May 1917. He was wounded at Messines, Belgium on 7 June and mentioned in dispatches. On 8 August 1918 near Cerisy-Gailly, France, he saved his battery's guns and the lives of many of his men; he was awarded the Military Cross. For his actions throughout the period February to August, he won a Bar to his M. C. In the latter month he was accidentally injured and transferred to hospital in England. He was to be granted a disability pension for the injury, but voluntarily surrendered it in 1922.

On 6 January 1916 at the Church of St Edward the Confessor, Hound, Southampton, Fergusson had married Effie Hazel Skinner who accompanied him to Australia where his A. L. F. appointment terminated on 25 March 1919. After working in the country in New South Wales and Victoria, he bought a dairy farm at Whittlesea in 1927 and was a member of the local shire council from 1930 to 1934 (president 1931-32). As an Independent United Australia Party candidate, in 1932 he unsuccessfully contested the Legislative Assembly seat of Evelyn. In 1934-39 he managed branches of a pastoral company in New South Wales and Victoria.

Serving in the Militia in 1926-32 and again from 1936, Fergusson was given command of the 8th (Indi) Light Horse Regiment and promoted to lieutenant colonel in 1939. He was seconded to the A.I.F. And took command of the 6th Divisional Reconnaissance (later Cavalry) Regiment on 13 October. 'A man who spoke only when necessary, and then forcefully', he was nicknamed 'Ruthless' after telling his troops that he would be ruthless with any soldier who appeared incorrectly dressed. He was firm and austere, trained the unit well, and set high standards of personal conduct and technical efficiency. The regiment reached the Middle East in February 1940. On 9 March 1941 Fergusson was seriously wounded in the siege of the Italian stronghold of Giarabub, Libya, and was repatriated in June. For his services in Cyrenaica, he was awarded the Distinguished Service Order and mentioned in dispatches.

Fergusson returned to the Middle East in November. He commanded the 2nd/17th Battalion in January-February 1942 in Syria and embarked for Australia in March. Promoted temporary brigadier next month, in 1942-44 he successively led the 1st and 2nd Armoured and the 2nd Infantry brigades. In New Guinea, from August 1944, he commanded the 8th Infantry Brigade in operations around Madding and Wewak, and was once more mentioned in dispatches. Back home, on 16 October 1945 he transferred to the Reserve of Officers as honorary brigadier. In 1946 Fergusson stood as a Liberal Party. Candidate for the Senate, but was defeated. That year he bought

SHI number 1390138 Study number Heritage Day 5

Item name:	Moreton Bay Private Graves			
Location:	13374 Golden Highway Leadville 2831		Warrumbungle	
	property near Leadville. He maintained he enjoyed shooting, golf, tennis and billiard Legacy, the Big Brother Movement and the	ales; in 1949 he moved to Moreton Bay, a fa s political interests, holding executive positi s. Retiring to Sydney in 1966, he gave gener he Girl Guides' Association. Fergusson died His wife survived him, as did four of their s ed in action in 1942 in Papua.'	ions in the party, and rously of his time to on 27 September 1975 at	
Themes	National theme 2. Peopling	State theme Convict	Local theme	
	7. Governing	Defence		
	9. Phases of Life	Birth and Death		
Designer:				
Builder:				
Year started:	1866 Year completed:	1987	Circa: No	
Physical description:	The private graveyard on 'Moreton Bay' is located in the Shearer's hut Paddock, near the Shearing Shed and quarters. There are six memorials or headstones in this grave yard. The oldest headstone was relocated here from Campbell's paddock some 8 kilometres away, and is now almost indecipherable. It appears to be the headstone of children 'Elizabeth' and 'Mary', daughters of James and Catherine Campbell. The Campbell's are the namesakes of the paddock in which the graves were located.			
	William Waterford's marble headstone originally had a wrought iron rail fence around it, which is no longer standing. The headstone was crafted by D. B.Acton of Mudgee. The headstone was erected by his son Hugh James Waterford whose initials are written across the base of the stone.			
	served in the two World Wars, and who di	sson family. Brigadier Maurice Alfred Ferg ed on the 27th /9/1975. He was decorated w e life spanned from 10th/8/1892 to 3 /12 /19	ith the DSO twice. Beside	
	Also monuments to Maurice Frederick Fergus 'Paddy' Fergusson, born 26/6/1927 and who died on the 15/5/2000 (son of Brig. Fergusson) and Olive Norma Fergusson (Sister to Brig. Fergusson, and also known as Aunt Babe) 1899 to 1987.			
	The grave site is now open in the paddock. It had been fenced with timber posts and wire mesh to protect it from livestock. The fence was destroyed in the Sir Ivan fire of February 2017. The graves were previously beneath a large White Cedar Tree (Melia Azedarach), which has since been cut down due to uplifting and damaging the graves.			
Physical condition level:				
Physical condition: Archaeological potential level:		's grave stone has been dislodged from its b	ase.	
Archaeological potential Detail: Modification dates:				
management:	<ul> <li>Continue to maintain monuments in good</li> <li>The curtilage or setting of this site shall be around it.</li> </ul>	condition. e taken as being the grave site as described a	and an area of 5 metres	
Management:	Management category	Management name		

Further comments:

This report was produced using the State Heritage Inventory application provided by the Heritage Division, Office of Environment and Heritage

SHI number 1390138 Study number Heritage Day 5

	Item name:	Moreton Bay Private	e Graves		g
	Location:	13374 Golden Highwa	y Leadville 2831		Warrumbungle
	Criteria a): [Historical significance]				
		Local associative signif in the district and with t	ficance for its connection with Willian the Fergusson family.	n Waterford who was an early a	nd successful settler
	Criteria c): [Aesthetic/ Technical significance]				
	Criteria d): [Social/Cultural significance]				
	Criteria e): [Research significance]				
	Criteria f): [Rarity]				
	Criteria g): [Representative]				
]	ntactness/Integrity:				
	References:		Title and death recoi Birth and Death recoi 'Fergusson, Maurice A	rds Alfred' in Australian Dictionary	Year
	Studies:	Author Hickson & Cameron Peter Duggan	<b>Title</b> Coolah Shire Community Based H Warrumbungle Shire Community	Heritage Study Heri	aberYeartage Day 520042018
	Parcels:	Parcel code Lot 28	number Section number	Plan codePlanDP7507	number 40
	Latitude:	-32.076323		<b>Longitude:</b> 149.60609	8
	Location validity:			Spatial accuracy:	
	Map name:			Map scale:	
	AMG zone:		Easting:	Northi	ng:
	Listing:	Name	<b>Title</b> Heritage study	Num	ber ListingDate 08/09/2005
	Data entry:	Data first entered: 02/1	11/2004 Data updated:	24/10/2018	Status: Completed

This report was produced using the State Heritage Inventory application provided by the Heritage Division, Office of Environment and Heritage

Full report

SHI number 1390138 Study number Heritage Day 5

Page 5 of 9

### Item name: Moreton Bay Private Graves

Location: 13374 Golden Highway Leadville 2831

Warrumbungle

#### Image:



Caption:	Private cemetery in the distance under the Cedar Tree on the RHS of image.
Copy right:	B.J. Hickson
Image by:	B.J. Hickson
Image date:	26/10/2004
Image number:	
Image url:	http://www.environment.nsw.gov.au/maritimeheritageapp/resources/Heritage/shi/139/139 0138b1.jpg
Thumbnail url:	http://www.environment.nsw.gov.au/maritimeheritageapp/resources/Heritage/shi/139/t_13 90138b1.jpg
Image:	

Date: 24/10/2018 Full report
This report was produced using the State Heritage Inventory application provided by the Heritage Division, Office of Environment and Heritage

SHI number 1390138 Study number Heritage Day 5

#### Item name: Moreton Bay Private Graves

Location: 13374 Golden Highway Leadville 2831

Warrumbungle



Caption: Moreton Bay Private Graves - Grave of William Waterford an emanicipated convict.

•	
Copy right:	B.J. Hickson
Image by:	B.J. Hickson
Image date:	26/10/2004
Image number:	
Image url:	http://www.environment.nsw.gov.au/maritimeheritageapp/resources/Heritage/shi/139/139
	0138b2.jpg
Thumbnail url:	http://www.environment.nsw.gov.au/maritimeheritageapp/resources/Heritage/shi/139/t_13
	90138b2.jpg

SHI number 1390138 Study number Heritage Day 5

### Item name: Moreton Bay Private Graves

Location: 13374 Golden Highway Leadville 2831

Warrumbungle



Caption: Morteon Bay Private Graves - Gravestone of two of the Campbell children

-	
Copy right:	B.J. Hickson
Image by:	B.J. Hickson
Image date:	26/10/2004
Image number:	
Image url:	http://www.environment.nsw.gov.au/maritimeheritageapp/resources/Heritage/shi/139/139
	0138b3.jpg
Thumbnail url:	
	90138b3.jpg

SHI number 1390138 Study number Heritage Day 5

### Item name: Moreton Bay Private Graves

Location: 13374 Golden Highway Leadville 2831

Warrumbungle



Caption:	Moreton Bay Private Graves, detail of William Waterford's grave stone
Copy right:	Warrumbungle Shire Council
Image by:	Peter Duggan
Image date:	19/01/2018
Image number:	
Image url:	http://www.environment.nsw.gov.au/maritimeheritageapp/resources/Heritage/shi/WebAP
	P/345cebc86cc26824769a136515838d7fdb1.JPG
Thumbnail url:	
	P/Inumb_test345cebc86cc26824769a136515838d7tdb1.JPG
i numbhan uri:	P/Thumb_test345cebc86cc26824769a136515838d7fdb1.JPG

SHI number 1390138 Study number Heritage Day 5

### Item name: Moreton Bay Private Graves

Location: 13374 Golden Highway Leadville 2831

Warrumbungle



Caption:	Moreton Bay Private Graves, view looking north at Fergusson family graves
Copy right:	Warrumbungle Shire Council
Image by:	Peter Duggan
Image date:	19/01/2018
Image number:	
Image url:	http://www.environment.nsw.gov.au/maritimeheritageapp/resources/Heritage/shi/WebAP
	P/3456e465f6b330a4337be17aa70a6df1c34.JPG
Thumbnail url:	http://www.environment.nsw.gov.au/maritimeheritageapp/resources/Heritage/shi/WebAP
	P/Thumb_test3456e465f6b330a4337be17aa70a6df1c34.JPG

SHI number 1390137 Study number Heritage Day 5

Warrumbungle

### Item name: Moreton Bay Shearing Shed and Shearers' Quarters

ion

Address:	13374 Golden Highway			Planning:	Northern
Suburb/nearest town:	Moreton Bay Pastoral Station				
Local govt area: State: Other/former names:	Warrumbungle NSW			Parish: County:	: Bowman : Bligh
Area/group/complex:				Group	) ID:
Aboriginal area:	Gamilaroi				
Curtilage/boundary:					
Item type:	Built	Group:	Farming and Grazing	Category: Other	r - Farming & Grazing
Owner:					
Admin codes:		Code 2:		Code 3:	
Current use:	Shearer's quarters no longer use	ed, Wool s	shed: casually used.		
Former uses:	Shearers quarters and wool she	ed			
Assessed significance:	Local Endorsed significance:				
	The Shearing shed and quarters are significant in illustrating the evolution of shearing technology and practices of the mid Nineteenth to early Twentieth Centuries starting with the very early slab shed of the mid 19th Century and the later substantial 1930s addition. The proporty has historical connection to emancipated convict William Waterford with the first section of the shearing shed probably constructed in his son William's time there. The property is also association with the Bowman and Fergusson families, who are important early settlers in the district.				

SHI number 1390137 Study number Heritage Day 5

#### Item name: Moreton Bay Shearing Shed and Shearers' Quarters

Location: 13374 Golden Highway Moreton Bay Pastoral Station

Warrumbungle

Historical notes William Waterford was born in Godstone, Surrey, England on the 1st November, 1800. He was a groom and of provenance: ploughman when on 19th March, 1821 he was sentenced at the Kent Assizes to transportation for 14 years penal servitude. His crime is not on record but 14 years was the original sentence for a petty crime. Life was for more serious cases. He arrived in Sydney on the ship 'Minerva' on 16th December, 1824 which was soon after his 21st birthday. He was one of 178 convicts on the ship on a journey of 179 days.

Waterford was luckier than many other convicts. On his arrival he was assigned as a servant to George Bowman, a farmer and a grazier, of considerable means who lived at Richmond on the Hawkesbury River. He remained in Bowman's employ long after he received his freedom.

In 1836-37 William went north to an area now known as Terry Hie Hie in the Warialda district and is said to have been with the explorer Oxley on some of his expeditions into the area. He was certainly one of the first white men in the district and is reputed to have given an Aboriginal five pounds to show him around the locality.

In the area around Warialda, William took up a large acreage for George Bowman - an area shown on the map as waste land. In 1871 a big law case was held in Sydney to decide the ownership of 40,000 acres of this land. William accompanied by his son William went to Sydney to give evidence in the case. Mr. Macanash, the owner of Gurley Station, a large adjoining owner, was the plaintiff. The case dragged on for years and Bowman lost it.

In 1840 William took up a holding called Bannockburn in the Inverell district for himself. This was to be the first home of William and his wife Elizabeth and the first time that he had land in his name. He must have worked hard to develop it for some time before he sold the property to James Hale. The reputed price was thirty thousand pounds. After selling Bannockburn William was granted a publican's licence under the sign 'The Farmer's Arms' at Murrurundi on 5th September, 1854 and then the 'Chain of Ponds' near Singleton.

A few years later his wife Elizabeth was killed in a buggy accident. They had no children and had been married for 22 years. His previous wives had died in child birth or soon after.

After Elizabeth's death William sold all his property and, now a well-respected man of considerable means for those times, he sailed for Ireland to visit his late wife's relatives. He was now 56 years old and had led an arduous life in the 35 years he had spent in Australia. Whether he was looking for any event he soon found one. On the ship he met another Elizabeth, who was returning to Ireland. She had gone to America to be married but the arrangements had gone awry and she was returning home a disappointed woman.

Eliza was 26 and from her photos a comely lass. They were married soon after arriving in Ireland. Their first child William was born at Rathcormac, Cork on 27th June, 1859.

It is said that William spent his money very openhandedly in Ireland. He paid high wages to his workmen, thus a demand for higher wages all round. With such lavishness, the money started to run out so William an his family returned to Australia. His son was one year of age. Again after joining up with Bowman, William managed Merotherie, a property between Leadville and Birriwa. At the same time he took up land for himself in the same district and called the property Moreton Bay. This was to be the home of William and Eliza until William's death in 1876. The original home, roofed with shingles, stood for many years. Two more children were born there, Hugh James in 1851 and Ellen Belle in 1863. Part of the property was in the names of his children so he had to build huts on their blocks and have them spend some time there to conform with the conditions of settlement.

The sons, William and Hugh, commenced school at St. Stanislaus College at Bathurst in 1874 thereby starting a tradition that continued through four generations. William Snr. was killed when he fell from a horse on 17th November, 1876. He is buried on Moreton Bay station where his grave and headstone are well maintained. His wife Eliza survived him by 30 years. She died on 14th October, 1906.

The elder son of William and Eliza, William worked the property Moreton Bay. At the age of 27 years William Jnr. married Catherine Mary Carney, of Mudgee on 4th August, 1886. The couple had about 13 years of living at Moreton Bay. Then because of the low wool prices and the failure of some of the banks in the depression they

SHI number 1390137 Study number Heritage Day 5

			Heritage D	
Item name:	Moreton Bay Shearing	g Shed and Shearers' Quarters		
Location:	13374 Golden Highway	Moreton Bay Pastoral Station	Warrumbungle	
	sold their property to Jan Mudgee.	mes Bowman of nearby Merotherie Station. Th	ey then moved with their children to	
	In 1928 Leslie Bowman Jerrys Plains. He started brother then went to live Mendooran, a property of Leslie took over the nor Bay. He sold this proper consisted of 4,000 acres	Moreton Bay station from William Waterford J a acquired Moreton Bay. He was the fourth son I his pastoral career at Jerrys Plains and in 1898 e at Merotherie. After his marriage in 1918 he b of about 10,000 acres that was leased by the Bo thern portion of Merotherie, containing 3946 ac rty in 1949 to Maurice Alfred Fergusson, and w s of fertile grazing country, and has continued pa	of James and Alice Clara Bowman of 8 when his father died Leslie and his older became manager of 'Myall Plains', bowman Brothers partnership. In 1928 cres, which was originally named Moreton vent to live in Singleton. The property then astoral operations there ever since.	
	in the district and is past fattening. Ample watering	oneers of Australia' relates that the Moreton Bay tured with an abundance of natural grasses, idea ng facilities are provided by wells, bores and da 4,000 Merino sheep of pure Tasmanian blood,	ally adapted to wool growing and stock ams. In addition to the annual shearing,	
Themes:	<ul> <li>National theme</li> <li>2. Peopling</li> <li>5. Working</li> <li>3. Economy</li> <li>9. Phases of Life</li> </ul>	State theme Convict Labour Pastoralism Persons	Local theme	
Designer:		reisons		
Builder:				
Year started:	1870 V	/ear completed:	Circa: Yes	
	The shearing shed has be section of the shed has tw	een built in two main stages. Clad mostly in cor wo walls of slab construction. The roof of this s nally timber shingled, but was later replaced wi	rrugated iron walls and roof, the oldest section, which is high pitched gable ended	
	The floor of the newer section of the shed is raised to a higher level, with sheep pens below, and has a gable ended roof. A smaller roof skillion on one side slopes down over an additional room. Both sections of the shed are timber framed, usually with timbers in the round. The oldest timber joints were fixed in place with timber dowels. The sheep chutes leading to the ground pens are metal lined with awnings over.			
	modern fences have also	ed with split timber railings and posts with timb been added over time including the construction earing shed is still driven by the original engine	on of a round race in square sawn timbers.	
Physical condition level:	corrugated iron walls and for the head shearer or or	er shearers' quarters, used for storage today. It is d gable roof. Internally there are six rooms. One verseer, and the others would have accommoda with wide cypress boards.	e would have been the accommodation	
Physical condition:	Shearing shed - good Shearers quarters - fair			

This report was produced using the State Heritage Inventory application provided by the Heritage Division, Office of Environment and Heritage

SHI number 1390137 Study number Heritage Day 5

Warrumbungle

### Item name: Moreton Bay Shearing Shed and Shearers' Quarters

Location: 13374 Golden Highway Moreton Bay Pastoral Station

Location:	15574 Golden Highway	Moreton Bay Pastoral Station	w arrumbung	gie
Archaeologica potential level				
Archaeological potential Detail: Modification dates:	:			
		of this site shall be taken as being the shearing shed, timber p cribed and an area of 10 metres around them.	alisade sheep pens and	the
Management:	Management category	Management name		
further comments:				
Criteria a): [Historical significance]				
	-	ng shed has associations with ex-convict and pastoralist Will the 1860s. The property was later held by the Bowman and t		
Criteria c): [Aesthetic/ Technical significance]	substantial alterations ca	ng shed is significant as a largely intact mid Nineteenth Cent rried out c.1930s. It demonstrates the changing technology in hods from the Nineteenth to Twentieth centuries.		
Criteria d): [Social/Cultural significance]				
Criteria e): [Research significance]	•	ers' Quarters demonstrates the agricultural practices of the latatably the temporary housing of paid labour.	te Nineteenth and early	7
Criteria f): [Rarity]				
Criteria g): [Representative]	The shearing shed is a ra additions that is intact ar	are local example of a Nineteenth Century shearing shed with and well maintained.	h substantial c.1930s	
ntactness/Integrity:	•	e representative of the various functional structures to be fou early Twentieth Centuries.	ind on pastoral properti	es of
References:	Author Roy Cameron	<b>Title</b> Moreton bay Station	<b>Ye</b> 20	<b>ar</b> 105
Studies:	Author Hickson & Cameron Peter Duggan	<b>Title</b> Coolah Shire Community Based Heritage Study Warrumbungle Shire Community Based Heritage Study	Heritage Day 5 2	2 <b>ear</b> 2004 2018

This report was produced using the State Heritage Inventory application provided by the Heritage Division, Office of Environment and Heritage

SHI number 1390137 Study number Heritage Day 5

Warrumbungle

### Item name: Moreton Bay Shearing Shed and Shearers' Quarters

n

Parcels:	Parcel code	<b>Lot number</b> 28	Section number	<b>Plan code</b> DP	<b>Plan number</b> 750740	
Latitude:	-32.076863			Longitude:	149.605114	
Location validity:				Spatial accuracy:		
Map name:				Map scale:		
AMG zone:			Easting:		Northing:	
Listing:	Name		<b>Title</b> Heritage study		Number	<b>ListingDate</b> 08/09/2005
Data entry:	Data first entered:	02/11/2004	Data updated:	24/10/2018	Statu	s: Completed

SHI number 1390137 Study number Heritage Day 5

### Item name: Moreton Bay Shearing Shed and Shearers' Quarters

Location: 13374 Golden Highway Moreton Bay Pastoral Station

Warrumbungle

#### Image:



Caption:	Morton Bay shearing shed
Copy right:	B.J. Hickson
Image by:	B.J. Hickson
Image date:	26/10/2004
Image number:	
Image url:	http://www.environment.nsw.gov.au/maritimeheritageapp/resources/Heritage/shi/139/139 0137b1.jpg
Thumbnail url:	http://www.environment.nsw.gov.au/maritimeheritageapp/resources/Heritage/shi/139/t_13 90137b1.jpg



SHI number 1390137 Study number Heritage Day 5

### Item name: Moreton Bay Shearing Shed and Shearers' Quarters

Location: 13374 Golden Highway Moreton Bay Pastoral Station

Warrumbungle

Caption:	Morton Bay shearing shed
Copy right:	B.J. Hickson
Image by:	B.J. Hickson
Image date:	26/10/2004
Image number:	
Image url:	http://www.environment.nsw.gov.au/maritimeheritageapp/resources/Heritage/shi/139/139
	0137b2.jpg
Thumbnail url:	http://www.environment.nsw.gov.au/maritimeheritageapp/resources/Heritage/shi/139/t_13
	90137b2.jpg

Image:



Caption:	Eastern end of Morton Bay shearing shed. This section dates back to the end of the 19th
	century.
Copy right:	B.J. Hickson
Image by:	B.J. Hickson
Image date:	26/10/2004
Image number:	
Image url:	http://www.environment.nsw.gov.au/maritimeheritageapp/resources/Heritage/shi/139/139
	0137b3.jpg
Thumbnail url:	http://www.environment.nsw.gov.au/maritimeheritageapp/resources/Heritage/shi/139/t_13 90137b3.jpg

SHI number 1390137 Study number Heritage Day 5

### Item name: Moreton Bay Shearing Shed and Shearers' Quarters

Location: 13374 Golden Highway Moreton Bay Pastoral Station

Warrumbungle



Caption:	Shearer's quarters with grave sight to the LHS of image under the Cedar tree (since cut down)
Copy right:	B.J. Hickson
Image by:	B.J. Hickson
Image date:	26/10/2004
Image number:	
Image url:	http://www.environment.nsw.gov.au/maritimeheritageapp/resources/Heritage/shi/139/139 0137b5.jpg
Thumbnail url:	http://www.environment.nsw.gov.au/maritimeheritageapp/resources/Heritage/shi/139/t_13 90137b5.jpg

SHI number 1390137 Study number Heritage Day 5

### Item name: Moreton Bay Shearing Shed and Shearers' Quarters

Location: 13374 Golden Highway Moreton Bay Pastoral Station

Warrumbungle



Caption:	Moreton Bay Wool Shed, view looking south west
Copy right:	Warrumbungle Shire Council
Image by:	Peter Duggan
Image date:	19/01/2018
Image number:	
Image url:	http://www.environment.nsw.gov.au/maritimeheritageapp/resources/Heritage/shi/WebAP
	P/3452c5dd0bb803e42dbb552252b0afa614b.JPG
Thumbnail url:	
	P/Thumb_test3452c5dd0bb803e42dbb552252b0afa614b.JPG

SHI number 1390137 Study number Heritage Day 5

### Item name: Moreton Bay Shearing Shed and Shearers' Quarters

Location: 13374 Golden Highway Moreton Bay Pastoral Station

Warrumbungle



Caption:	Moreton Bay Wool Shed, view looking south east
Copy right:	Warrumbungle Shire Council
Image by:	Peter Duggan
Image date:	19/01/2018
Image number:	
Image url:	http://www.environment.nsw.gov.au/maritimeheritageapp/resources/Heritage/shi/WebAP
	P/3455226ac6be8634e8ea831f424227d6116.JPG
Thumbnail url:	http://www.environment.nsw.gov.au/maritimeheritageapp/resources/Heritage/shi/WebAP
	P/Thumb_test3455226ac6be8634e8ea831f424227d6116.JPG

SHI number 1390137 Study number Heritage Day 5

### Item name: Moreton Bay Shearing Shed and Shearers' Quarters

Location: 13374 Golden Highway Moreton Bay Pastoral Station

Warrumbungle



Caption:	Moreton Bay Wool Shed, internal view looking west
Copy right:	Warrumbungle Shire Council
Image by:	Peter Duggan
Image date:	19/01/2018
Image number:	
Image url:	http://www.environment.nsw.gov.au/maritimeheritageapp/resources/Heritage/shi/WebAP
	P/3459b7b77dd95cf4af48f9ed7c69a945d40.JPG
Thumbnail url:	http://www.environment.nsw.gov.au/maritimeheritageapp/resources/Heritage/shi/WebAP P/Thumb_test3459b7b77dd95cf4af48f9ed7c69a945d40.JPG

SHI number 1390137 Study number Heritage Day 5

### Item name: Moreton Bay Shearing Shed and Shearers' Quarters

Location: 13374 Golden Highway Moreton Bay Pastoral Station

Warrumbungle



Caption:	Moreton Bay Shearer's Quarters, view looking south east
Copy right:	Warrumbungle Shire Council
Image by:	Peter Duggan
Image date:	19/01/2018
Image number:	
Image url:	http://www.environment.nsw.gov.au/maritimeheritageapp/resources/Heritage/shi/WebAP
	P/345ec532fd667ff486eaf87e93935a0a014.JPG
Thumbnail url:	http://www.environment.nsw.gov.au/maritimeheritageapp/resources/Heritage/shi/WebAP
	P/Thumb_test345ec532fd667ff486eaf87e93935a0a014.JPG

SHI number 1390210 Study number Heritage Day 11

Warrumbungle

#### Item name: Mount Oeba Homestead

Location: 1100 Gundare Road Coolah 2843

Address:	1100 Gundare Road			Planning: Northern
Suburb/nearest town:	Coolah 2843			
Local govt area: State: Other/former names:	-			Parish: Gundare County: Napier
Area/group/complex:				Group ID:
Aboriginal area:	Gamilaroi			
Curtilage/boundary:				
Item type:	Built	Group: Farr	ning and Grazing	Category: Homestead Complex
Owner:				
Admin codes:		Code 2:		Code 3:
Current use:	Residence			
Former uses:	Residence			
Assessed significance:	Local		Endorsed	significance:
	A residence that has develo Original early settlers resid			esting and varied number of owners.

SHI number 1390210 Study number Heritage Day 11

#### Item name: Mount Oeba Homestead

Location: 1100 Gundare Road Coolah 2843

Warrumbungle

Historical notes The land on which the Mount Oeba homestead is situated in now known as portion 48 in the Parish of Gundare, of provenance: County of Napier. Prior to the land in this area being subdivided by the Crown it would of been in the area of the Gundare Run and later in the Gundare Holding. In 1873 a large area was excised out of the Holding for the provision of a water reserve. The south-western corner of the water reserve was situated near where the Mount Oeba homestead stands today. The foregoing information is gleaned from an 1882 issue of the map of the Parish of Gundare which also shows that Duncan McRae held land much further up Gundare Creek, a 40 acre block which appeared to be well placed for a source of water. Perhaps, at one stage McRae may have held a run or a holding lease over the adjoining area. He did have freehold land closer to Gundare station and within Queensborough.

It is surmised that the first crown subdivision in the Gundare Holding provided for an area which, more or less in later years, was to become the Mount Oeba property. The name of the person who was granted the first crown lease, in 1877, is not known, but evidently he was a hard worker for within 29 years he had completely enclosed the lease with 10.8 miles of fencing and cleared 1600 acres. A plan prepared by surveyor Finn in 1898 and approved by the Lands Office in 1899, shows the boundaries of portion 29, containing an area of 2128 acres, portion 29 of 1264 acres, and portion 48 of 710 acres, making a total of 4,102 acres.

In 1901 a conditional lease was granted to William James Gilmore over portion 19 and portion 48 totalling 2828 acres. Robert Henry Gilmore, the father of William, was born in New York State, USA, in 1836. He came to the gold fields of Mudgee, moved north to Coolah, as a blacksmith in about 1860. William their first son was the original selector of Mount Oeba station near Coolah. He had played a part in the development of Coolah which resulted in a street named after the family.

In 1910 Gilmore's conditional purchase was taken over by Colin Bowman Cameron who held it for three years. Then it was transferred to Osborne Johnstone Jenkins. On 7th September 1914, in the Mudgee Guardian, E.J. Scully and Co. Ltd., stock and station agents of Coolah, stated that they had received instructions to sell the Mount Oeba property by public auction. This land was situated eight miles from Coolah, and contained 2837 acres, and the title of settlement lease had 15 years to run with another 12 years continuance. The agents pointed out that Mount Oeba was well watered by Gundare Creek and numerous springs, which was a never failing supply.

Erected on the property was an eight room weatherboard cottage, with nearby necessary outbuildings and sheep yards etc. The whole boundary of the property had been wire netted, with four sheep and one horse paddock and two Lucerne paddocks comprising about 20 acres. There was a splendid orchard of young fruit trees all in full bearing.

The country was composed of basaltic hills, well covered with the best of wool producing grasses, free from burrs. The agent added, that the hilly nature of Mount Oeba, endows it with drought resisting qualities. The country was timbered with box, apple tree, stringy bark and kurrajong. The place was practically free from rabbits and was capable of carrying a sheep to the acre.

The successful bidder was Richard Cecil Stephen (1857-1962) who was to remain on Mount Oeba for a period of 40 years from 1914 to 1954. Richard was born in Petersham, the son of Cecil B. and Alice J. Stephen. He held for a short period of time an interest in the 640 acres of portion 46, Parish at Gundare, which later became part of the property known as the Bowery, one owner being Ruth Vida and Herbert Greaves Wright. Richard or 'Dick' as he was known locally was born into a well known legal family, who had connections with solicitors Stephen and Jacques. He married May Lang Campbell in 1913 and brought his young wife to live on Mount Oeba. May died in 1935, and he married the widow of Leslie McMaster (nee Kath Eaton) in 1946. His only son, Campbell, a Flight Sergeant in the RAAF air crew (459 Squadron) was killed in the Middle East in 1942, age 21 years. 'Dick' was a member of the Coolah Shire Council for 26 years from 1923 to 1949, holding the position of President for 14 consecutive years. He instigated many improvements whilst a councillor including the planting of the avenue of poplar trees along the old section of the Cassilis Road which once led into Coolah downstream from the present bridge. In recognition of his service to the community he was invited by the Coolah Shire on the 19th August, 1954 to officially open the new Shire Council Chambers at Coolah. He retired to Bowral and passed

SHI number 1390210 Study number Heritage Day 11

#### Item name: Mount Oeba Homestead

Location: 1100 Gundare Road Coolah 2843

Warrumbungle

away on 24th August, 1962.

The 1915 Pastoral Directory disclosed that at his property, Mount Oeba, R.C. Stephen was running 7 cattle and 1779 sheep, whilst his neighbours, namely E.S.Colley of The Bowery, had 9 cattle and 1705 sheep; P.R. Schiemer of Mount Angle had 23 cattle and 2549 sheep, and W.T. Wesley of Gundare Station had 8 cattle and 1500 sheep.

Mount Oeba was purchased by Reginald Charles Barlow in September 1954. Reg was the owner of Pine Ridge Station, Leadville, from early 1951 until late 1953. He then lived on George Nott's small property West End, near Mount Mill, until he occupied Mount Oeba. He held Mount Oeba for ten years until September, 1964 when it was acquired by Sidney Eric and Patricia Esdaile, of 'Merrdgal', Collie.

Sid was a descendant of Edward William Esdaile who came to Australia in 1883, as a skilled instrument maker. In 1895 Edward William went into business on his own manufacturing optical, and mathematical implements. The firm of Edward Esdaile and Sons was regarded as the leader in this highly specialised field for many years and during the Second World War was the major supplier of navigation equipment to the Royal Australian Navy. Sid Esdaile was a councillor of the Coolah Shire Council from 1972 until 1977.

Mount Oeba property today consists of 2835 acres and is owned by Benevu Pty. Ltd. (George A. Esdaile).

Themes:	National theme 3. Economy	State theme Pastoralism	Local theme
	4. Settlement	Accommodation	
	4. Settlement	Accommodation	
Designer:	unknown		
Builder:			
Year started:	1877 Year completed:		Circa: Yes
Physical description:	corrugated iron and weatherboards. The he strongest influence the 1920s era with Fed attractive porch leads to the garden where original shepherds house, set on timber be original fireplace.	many extensions with hipped and gable end ouse has evolved over many years and in me eration style brackets and posts, casement w once the visitors approached the house. At arers close to the ground. Its walls are slab	any periods with the vindows and gable ends. An the core of the house is an timber and it contains the
Physical condition level:	Part of the house group is a lighting shed, mill, before the house was connected to m	where power was generated by diesel powe ains power.	r and connected to a Quirk
Physical condition: Archaeological potential level:	Very Good		
Archaeological potential Detail: Modification dates:			
management:	- Continue to maintain building in good ord - Continue to research the history of the pla - The curtilage or setting of this place shall described and an area of 10 metres around		rmer lighting shed as
	Management category	Management name	

Full report

This report was produced using the State Heritage Inventory application provided by the Heritage Division, Office of Environment and Heritage

SHI number 1390210 Study number Heritage Day 11

Warrumbungle

#### Item name: Mount Oeba Homestead

Location: 1100 Gundare Road Coolah 2843

### Further comments:

Further comments:						
Criteria a): [Historical significance]						
			nificance for its connectior eteenth through the Twenti		ominent local citizer	ns who
-		attractive late Nine ial period in the 192	teenth Century homestead 0s.	with a long history o	f alterations with the	2
Criteria d): [Social/Cultural significance]						
Criteria e): [Research significance]						
Criteria f): [Rarity]						
Criteria g): [Representative]						
Intactness/Integrity:						
References:	Author Roy Cameron		Title Around the Black Stum	p		<b>Year</b> 1993
Studies:	Author Hickson & Came Peter Duggan		ire Community Based Her Ingle Shire Community Ba		<b>Number</b> Heritage Day 11	<b>Year</b> 2004 2018
Parcels:	Parcel code	<b>Lot number</b> 48	Section number	<b>Plan code</b> DP	<b>Plan number</b> 754968	

Latitude:	-31.742861	Longitude:	149.805053	
Location validity:		Spatial accuracy:		
Map name:		Map scale:		
AMG zone:		Easting:	Northing:	
Listing:	Name	<b>Title</b> Heritage study	Number	<b>ListingDate</b> 08/09/2005

This report was produced using the State Heritage Inventory application provided by the Heritage Division, Office of Environment and Heritage

SHI number 1390210 Study number Heritage Day 11

#### Item name: Mount Oeba Homestead

Location: 1100 Gundare Road Coolah 2843

Data entry: Data first entered: 21/12/2004

Data updated: 11/10/2018

Warrumbungle

Status: Completed

SHI number 1390210 Study number Heritage Day 11

#### Item name: Mount Oeba Homestead

Location: 1100 Gundare Road Coolah 2843

Warrumbungle

#### Image:



Caption:	Mount Oeba Homestead - approx photo taken 1970.
Copy right:	unknown
Image by:	unknown
Image date:	14/12/2004
Image number:	
Image url:	http://www.environment.nsw.gov.au/maritimeheritageapp/resources/Heritage/shi/139/139 0210b3.jpg
Thumbnail url:	http://www.environment.nsw.gov.au/maritimeheritageapp/resources/Heritage/shi/139/t_13 90210b3.jpg

#### Image:



Caption:Mount Oeba HomesteadCopy right:B.J. HicksonImage by:B.J. HicksonImage date:14/12/2004

Image number:

Image url: http://www.environment.nsw.gov.au/maritimeheritageapp/resources/Heritage/shi/139/139 0210b5.jpg

SHI number 1390210 Study number Heritage Day 11

#### Item name: Mount Oeba Homestead

Location: 1100 Gundare Road Coolah 2843

Warrumbungle

Thumbnail url: http://www.environment.nsw.gov.au/maritimeheritageapp/resources/Heritage/shi/139/t\_13 90210b5.jpg

#### Image:



Caption: Mount Oeba Homestead- formerly the front steps.

Copy right:	B.J. Hickson	
Image by:	B.J. Hickson	

**Image date:** 14/12/2004

Image number:

Image url:	http://www.environment.nsw.gov.au/maritimeheritageapp/resources/Heritage/shi/139/139
	0210b1.jpg
Thumbnail url:	http://www.environment.nsw.gov.au/maritimeheritageapp/resources/Heritage/shi/139/t_13
	90210b1.jpg

SHI number 1390210 Study number Heritage Day 11

#### Item name: Mount Oeba Homestead

Location: 1100 Gundare Road Coolah 2843

Warrumbungle



Caption:	Mount Oeba Homestead
Copy right:	B.J. Hickson
Image by:	B.J. Hickson
Image date:	14/12/2004
Image number:	
Image url:	http://www.environment.nsw.gov.au/maritimeheritageapp/resources/Heritage/shi/139/139
	0210b2.jpg
Thumbnail url:	http://www.environment.nsw.gov.au/maritimeheritageapp/resources/Heritage/shi/139/t_13
	90210b2.jpg

SHI number 1390210 Study number Heritage Day 11

#### Item name: Mount Oeba Homestead

Location: 1100 Gundare Road Coolah 2843

Warrumbungle



Caption:	Mount Oeba Homestead- lighting and power shed.
Copy right:	Warrumbungle Shire Council
Image by:	Peter Duggan
Image date:	10/01/2018
Image number:	
Image url:	http://www.environment.nsw.gov.au/maritimeheritageapp/resources/Heritage/shi/WebAP
	P/34581805b9ab9dd431a873580f2e4144ef5.JPG
Thumbnail url:	http://www.environment.nsw.gov.au/maritimeheritageapp/resources/Heritage/shi/WebAP
	P/Thumb_test34581805b9ab9dd431a873580f2e4144ef5.JPG

SHI number 1390210 Study number Heritage Day 11

#### Item name: Mount Oeba Homestead

Location: 1100 Gundare Road Coolah 2843

Warrumbungle



Caption:	Old power switchboard at Mount Oeba
Copy right:	B.J. Hickson
Image by:	B.J. Hickson
Image date:	14/12/2004
Image number:	
Image url:	http://www.environment.nsw.gov.au/maritimeheritageapp/resources/Heritage/shi/139/139 0210b6.jpg
Thumbnail url:	http://www.environment.nsw.gov.au/maritimeheritageapp/resources/Heritage/shi/139/t_13 90210b6.jpg

SHI number 1390210 Study number Heritage Day 11

#### Item name: Mount Oeba Homestead

Location: 1100 Gundare Road Coolah 2843

Warrumbungle



Caption:	Mount Oeba Homestead
Copy right:	Warrumbungle Shire Council
Image by:	Peter Duggan
Image date:	10/01/2018
Image number:	

Image url: http://www.environment.nsw.gov.au/maritimeheritageapp/resources/Heritage/shi/WebAP P/3450502183a0cdb4d458f569c370e2dd0ee.JPG

Thumbnail url: http://www.environment.nsw.gov.au/maritimeheritageapp/resources/Heritage/shi/WebAP P/Thumb\_test3450502183a0cdb4d458f569c370e2dd0ee.JPG

SHI number 1391181 Study number

Item name: Nandi Hill Bora Ground

Location:

Warrumbungle

Address:			Planning: Northern
Suburb/nearest town:	Coonabarabran 2357		
Local govt area: State: Other/former names:	-		Parish: Nandi County: Gowen
Area/group/complex:			Group ID:
Aboriginal area:	Gamilaroi		
Curtilage/boundary:			
Item type:	Archaeological-Terrestrial	Group: Aboriginal	Category: Ceremonial site
Owner:			
Admin codes:		Code 2:	Code 3:
Current use:	Vacant		
Former uses:	Ceremonial site		
Assessed significance:	Local		Endorsed significance:
	place of importance to the co the long story of the Gamilar history of the area. It is an im district and has the potential t	mmunity as a link to past cultu aay people of the Coonabarabr portant physical component of to contribute to an understanding	by the Aboriginal people of Coonabarabran as a ral practices. The bora ground has associations with an district and is an important element of the cultural 'the Aboriginal heritage of the Coonabarabran ng of the cultural history of the region.

The site has a high level of local historical, historical association, aesthetic, social and technical/research significance. It also has a moderate local level of rarity, representativeness and integrity.

#### Item name: Nandi Hill Bora Ground

#### Location:

Warrumbungle

Historical notes According to Mulvaney and Kamminga ceremonial rock arrangements are found all over Australia but are most of provenance: common in the eastern parts of the continent. 'Over 1,000 are known from New South Wales and Queensland alone.' (Mulvaney & Kamminga, p.25)

Many features of earth or piled stones are identified as bora rings because of historical accounts of 'bora' ceremonies (initiation of boys) at such sites. Sixty-two bora rings have been identified in the region around Brisbane alone, and many others found widely in eastern New South Wales. (Mulvaney & Kamminga, p.26)

The general characteristics of bora ring arrangements as described by Mulvaney and Kamminga are:

- Stone-lined paths and concentric rings of earth or stones, requiring considerable labour to construct,
- · Circles linked by linear earthworks or pathways,
- Many ring arrangements are located on high places. (Mulvaney & Kamminga, p.26)

Bora grounds appear to have been more commonly constructed in elevated places. According to Flood:

... high country may have been of religious importance, associated with the belief in a sky god –Daramulan or Baiami – which was widespread in eastern Australia. Elevated, remote sites were preferred for ceremonies, particularly ceremonies such as initiation of the young men, from which women and children were excluded. (Flood, p.238-239)

The location and alignment of the Nandi Hill bora ground are consistent with the above observations. The pathways of the site appear to follow the lowest contours of the saddle between two mountains towards the skyline of a connecting ridge. It is possible that young men participating in ceremonies here would have progressed from the lowest point of the saddle to the top of the ridge.

According to Bill Robinson of the Burrabeedee Elders Group the bora ground adjacent to Nandi Hill would have consisted of three stone rings connected by pathways marked with stones. The pathways represented the journey of a boy from childhood to adulthood. The significance of the rings was as follows:

- First ring the boy as a child with his family
- Second ring adolescence
- Third ring adulthood

saddle between the two hills.

After reaching the third ring in the ceremony the young man would have been taken to nearby caves to learn the stories of the group presented through artworks. (Bill Robinson, 2006)

Themes:	National theme 2. Peopling	<b>State theme</b> Aboriginal cultures and interactions with e	Local theme
	9. Phases of Life	Events	
Designer:	Unknown		
Builder:	Unknown		
Year started:	Year completed:		Circa: No
· ·	-	phitheatre located between Nandi Hill and a thern boundary of the site. The ground slop direction.	
	natural trough created by the two hills and	a marked pathway following in the slope of saddle and some remnant rings. The bound ind in two parallel lines. Groups of rocks man	laries of the path are

Date: 07/12/2018 Full report Page 2 of 9 This report was produced using the State Heritage Inventory application provided by the Heritage Division, Office of Environment and Heritage

fallen trees identify one section of the path which leads to a large circular dish-shaped earthwork set into the

Item name:	Nandi Hill Bora Ground
Location:	Warrumbungle
Physical condition level	
Physical condition	: The site has been heavily disturbed by stock, rabbits and machinery. A contour drain has been cut through the lower part of the ground.
Archaeologica potential level	
Archaeological potential Detail: Modification dates:	
Recommended management:	Preserve the site as an open site.
Management:	Management category Management name
Further comments:	
•	The bora ground adjacent to Nandi Hill has associations with the long story of the Gamilaraay people of the Coonabarabran district and is an important element of the cultural history of the area. It is considered to have a high level of local historical significance.
	The bora ground has associations with the Gamilaraay people and has a high level of local historical association significance.
[Aesthetic/	The bora ground and its location have a high level of aesthetic significance. The remaining features of the site demonstrate a high degree of creative achievement. Accordingly the site has a high level of local aesthetic significance.
Criteria d): [Social/Cultural significance]	The bora ground has been identified by the Aboriginal people of Coonabarabran as a place of importance to the community as a link to past cultural practices. It has a high level of local social significance.
Criteria e): [Research significance]	The bora ground is an important physical component of the Aboriginal heritage of the Coonabarabran district. The site has the potential to contribute to an understanding of the cultural history of the region and has a high level of technical/research significance.
Criteria f): [Rarity]	The site is one of a few ceremonial grounds identified within the Coonabarabran area and has a moderate local level of rarity.
Criteria g): [Representative]	The bora ground is representative of Aboriginal ceremonial places within the Warrumbungle Shire.
Intactness/Integrity:	The site has a moderate level of integrity.

SHI number 1391181 Study number

#### Item name: Nandi Hill Bora Ground

Location:					Warru	mbungle
References:	Flood, J. Mulvaney, J. & Ka	mminga, J.	<b>Title</b> Archaeology of the I Prehistory of Austral	ia		<b>Year</b> 1995 1999
Studies:	Robinson, W. Author Ray Christison Peter Duggan		Information on initia oran Shire (former) He ngle Shire Community	ritage Study	<b>Number</b> dy	2006 <b>Year</b> 2006 2018
Parcels:	Parcel code	<b>Lot number</b> 7301	Section number	<b>Plan code</b> DP	<b>Plan number</b> 1150924	
Latitude: Location validity:	-31.269381			Longitude: Spatial accuracy:	149.256048	
Map name:	Coonabarabran			Map scale:	1:50 000	
AMG zone:	8735-S		Easting: 147		Northing: 383	
Listing:	Name		itle eritage study		Number	ListingDate
Data entry:	Data first entered:	14/09/2007	Data updated:	07/12/2018	Statu	is: Completed

SHI number 1391181 Study number

Item name: Nandi Hill Bora Ground

### Location:

Warrumbungle

#### Image:



Caption:	Nandi Hill Bora Ground, c.2006
Copy right:	Warrumbungle Shire Council
Image by:	Ray Christison
Image date:	
Image number:	
Image url:	http://www.environment.nsw.gov.au/maritimeheritageapp/resources/Heritage/shi/139/139 1181b5.JPG
Thumbnail url:	http://www.environment.nsw.gov.au/maritimeheritageapp/resources/Heritage/shi/139/t_13 91181b5.JPG

SHI number 1391181 Study number

Item name: Nandi Hill Bora Ground

Location:

Warrumbungle



Caption:	The bora ground looking uphill along the line of the identified marked pathway, c.2006
Copy right:	Warrumbungle Shire Council
Image by:	Ray Christison
Image date:	
Image number:	
Image url:	http://www.environment.nsw.gov.au/maritimeheritageapp/resources/Heritage/shi/139/139 1181b1.JPG
Thumbnail url:	http://www.environment.nsw.gov.au/maritimeheritageapp/resources/Heritage/shi/139/t_13 91181b1.JPG
Image:	

SHI number 1391181 Study number

Item name: Nandi Hill Bora Ground

Location:

Warrumbungle



Caption:	Nandi Hill Bora Ground, c.2006
Copy right:	Warrumbungle Shire Council
Image by:	Ray Christison
Image date:	
Image number:	
Image url:	http://www.environment.nsw.gov.au/maritimeheritageapp/resources/Heritage/shi/139/139 1181b2.JPG
Thumbnail url:	http://www.environment.nsw.gov.au/maritimeheritageapp/resources/Heritage/shi/139/t_13 91181b2.JPG
r	

SHI number 1391181 Study number

Item name: Nandi Hill Bora Ground

Location:

Warrumbungle



Caption:	Section of marked pathway more than a metre wide, visible beyond the fallen logs, c.2006
Copy right:	Warrumbungle Shire Council
Image by:	Ray Christison
Image date:	
Image number:	
Image url:	http://www.environment.nsw.gov.au/maritimeheritageapp/resources/Heritage/shi/139/139 1181b3.JPG
Thumbnail url:	http://www.environment.nsw.gov.au/maritimeheritageapp/resources/Heritage/shi/139/t_13 91181b3.JPG

SHI number 1391181 Study number

Item name: Nandi Hill Bora Ground

Location:

Warrumbungle



Caption:	Nandi Hill Bora Ground, c.2006
Copy right:	Warrumbungle Shire Council
Image by:	Ray Christison
Image date:	
Image number:	
Image url:	http://www.environment.nsw.gov.au/maritimeheritageapp/resources/Heritage/shi/139/139 1181b4.JPG
Thumbnail url:	http://www.environment.nsw.gov.au/maritimeheritageapp/resources/Heritage/shi/139/t_13 91181b4.JPG

SHI number 1390181 Study number Heritage Day 8

Warrumbungle

#### Item name: Narrawa Stone Sharpening Rock

Location: Narrawa Road Cobborah 2844

Location:	Narrawa Koad Cobboran 2844		warrumbungie	
Address:	Narrawa Road		Planning: Northern	
Suburb/nearest town:	Cobborah 2844			
Local govt area: State: Other/former names:	-		Parish: Boston County: Lincoln	
Area/group/complex:			Group ID:	
Aboriginal area:	Wiradiuri			
Curtilage/boundary:				
	Landscape	Group: Aboriginal	Category: Rock Engraving	
Owner:	Lundscup			
Admin codes:		Code 2:	Code 3:	
Current use:	nil			
	Aboriginal Stone sharpening ro	ock		
Assessed significance:				
_		nt stone sharpening grooves;	numerous and well defined, on sandstone boulder at	
Historical notes	the creek's edge. NPWS 'Aboriginal sites of NSW states: 'The rate at which sandstone weathers is unknown so the exact age of the grinding grooves cannot be established. The shallowest, worn examples are likely to be the oldest and the deeper. The more clearly defined ones are probably the youngest. A guide to the age of the axegrinding grooves is provided by the age of deposits on which edge-ground axes are found in south eastern Australia. Edgeground axes have been excavated, dating to no more than 2,000-3000 years ago, although in the north, edge-ground axes have been recovered from sites dating to about 18,000 years.'			
Themes:	National theme 2. Peopling	State theme	<b>Local theme</b>	
Designer:	1 0	C		
Builder:	Aboriginal			
Year started:	Year completed:		Circa: No	
	On the edge of the Wild Cat Creek is a large natural rock that has been used in the past as an Aboriginal stone axe or spear sharpening rock. Many grooves are cut deep into its surface, measuring roughly 200mm long and 50mm wide, which are evidence of the use of grinding to fashion stone tools. These may be very ancient markings as Stone grinding has been used by Aboriginals for up to 20,000 years. The edges of stone artefacts were sometimes finished by grinding, gradually smoothing and levelling the face worked upon. Water was sometimes used in this process which enhanced the abrading action, hence the location beside a stream or wat hole was preferred. (ref 'Tools weapons and culture' in a series produced by ATSIC on 'Indigenous Australia 1992)			
	called 'Aboriginal sites of NSW of the shaping and sharpening of hard volcanic stone and fastened Axe grinding groove sites can c there are more than 20). Sites w that approximately six hours of	' state that 'Axe grinding gro f stone implements called ed d to a wooden handle for use onsist of a single groove alth ith twenty to sixty individua rubbing are required to prod other thin implement being g	too's retreat'. The NSW NPWS in a publication oves are a type of Aboriginal site formed as a result ge-ground axes or hatchets. These were made of ough the majority have more than one (in this case grooves are not uncommon. Experiments suggest ace each groove. The deeper grooves are thought to round, or possibly, of the edge of the axe being cut	

SHI number 1390181 Study number Heritage Day 8

Item name:	Narrawa Stone Sharpening Rock				
Location:	Narrawa Road Cobborah 2844		Warrumbungle		
Physical condition level:					
Physical condition Archaeologica potential level	1				
Archaeological potential Detail: Modification dates:	:				
Recommended management:	Preserve the site as an open site.				
Management:	Management category	Management name			
Further comments:					
Criteria a): [Historical significance]					
	Narrawa stone sharpening rock has associations with the lives of the Wiradjuri people and has a high level of local historical association significance.				
Criteria c): [Aesthetic/ Technical significance]					
Criteria d): [Social/Cultural significance]					
	The site has the potential to contribute to an understanding of the cultural history of the region and has a high level of technical/research significance.				
Criteria f): [Rarity]					
	Narrawa stone sharpening rock is representative of Aboriginal occupation and food gathering sites within the Warrumbungle Shire.				
Intactness/Integrity:					
References:	Author NPWS (NSW) ATSIC	<b>Title</b> Aboriginal sites of NSW Indigenous Australia: 'Tools, weapons and Utensils'	<b>Year</b> 1988 1992		

Date: 28/10/2018

This report was produced using the State Heritage Inventory application provided by the Heritage Division, Office of Environment and Heritage

SHI number 1390181 Study number Heritage Day 8

Item name:	Narrawa Stone S	Sharpening Ro	ck			
Location:	Narrawa Road C	obborah 2844			Warrun	nbungle
Studies:	Author Hickson & Camer Peter Duggan		Shire Community Based I bungle Shire Community		Number Heritage Day 8 dy	<b>Year</b> 8 2004 2018
Parcels:	Parcel code	Lot number 31	Section number	<b>Plan code</b> DP	<b>Plan number</b> 754293	
Latitude:	-31.972465			Longitude:	149.239434	
Location validity:				Spatial accuracy:		
Map name:				Map scale:		
AMG zone:			Easting:		Northing:	
Listing:	Name		Title Heritage study		Number	ListingDate 08/09/2005
Data entry:	Data first entered:	30/11/2004	Data updated:	09/10/2018	Status	: Completed

SHI number 1390181 Study number Heritage Day 8

Page 4 of 6

Item name: Narrawa Stone Sharpening Rock

Location: Narrawa Road Cobborah 2844

#### Warrumbungle

#### Image:




Caption:	Narrawa Stone Sharpening Rock - former owner Barry Evans stands atop of the sharpening rock.
Copy right:	B.J. Hickson
Image by:	B.J. Hickson
Image date:	16/11/2004
Image number:	
Image url:	http://www.environment.nsw.gov.au/maritimeheritageapp/resources/Heritage/shi/139/139 0181b1.jpg
Thumbnail url:	http://www.environment.nsw.gov.au/maritimeheritageapp/resources/Heritage/shi/139/t_13 90181b1.jpg

SHI number 1390181 Study number Heritage Day 8

### Item name: Narrawa Stone Sharpening Rock

Location: Narrawa Road Cobborah 2844

Warrumbungle



Caption:	Narrawa Stone Sharpening Rock - detail of many grooves made by spear sharpening.
Copy right:	B.J. Hickson
Image by:	B.J. Hickson
Image date:	16/11/2004
Image number:	
Image url:	http://www.environment.nsw.gov.au/maritimeheritageapp/resources/Heritage/shi/139/139 0181b2.jpg
Thumbnail url:	http://www.environment.nsw.gov.au/maritimeheritageapp/resources/Heritage/shi/139/t_13 90181b2.jpg

SHI number 1390181 Study number Heritage Day 8

### Item name: Narrawa Stone Sharpening Rock

Location: Narrawa Road Cobborah 2844 Warrumbungle



Caption:	Narrawa Stone Sharpening Rock
Copy right:	Warrumbungle Shire Council
Image by:	Peter Duggan
Image date:	07/02/2018
Image number:	
Image url:	http://www.environment.nsw.gov.au/maritimeheritageapp/resources/Heritage/shi/WebAP
	P/3452f95eea5b3114398bde5a06fbd48db52.JPG
Thumbnail url:	http://www.environment.nsw.gov.au/maritimeheritageapp/resources/Heritage/shi/WebAP

2.JPG http://www.environment.nsw.gov.au/maritimeheritageapp/resources/Heritage/shi/WebAP P/Thumb\_test3452f95eea5b3114398bde5a06fbd48db52.JPG

Item name: Neilrex Hall

L	ocation:				Warrumbungle
					Neder
	Address:			Planning:	Northern
Suburb/near	rest town:	Neilrex 2831			
Local g	govt area:	Warrumbungle		Parish:	Binnaway
	State:	NSW		County:	Napier
Other/forme	er names:				
Area/group/	complex:			Group	ID:
Aborigi	inal area:	Gamilaroi			
Curtilage/b	oundary:				
I	tem type:	Built G	Group: Community Facilities	Category: Hall P	ublic
	Owner:				
Adm	nin codes:	С	ode 2:	Code 3:	
Cui	rrent use:	Vacant			
For	mer uses:	Community hall			
Assessed sign	nificance:	Local	Endors	ed significance:	
		A culturally significant item that v anniversaries.	was once the communities focus for	all manner of celebratio	ns, dances and

SHI number 1390191 Study number Heritage Day 9

Item name: Neilrex Hall

Location:

Warrumbungle

**Historical notes** Neilrex the name was the result of a tussle between local settlers and the Dept of Railways. The name is derived **of provenance:** from an honoured local resident Mr. Rex McNeil.

Richard Stephen (known as 'Rex') and John Joseph McNeil were born at Gordon, Victoria, in 1877 and 1876 respectively. They were two of six children born to Stephen Michael and Mary Ann McNeil (nee Shannon). Stephen Michael McNeil came from Nova Scotia in 1864 and worked as a miner at Dolby's Creek, Moorabool, Victoria. He married Mary Ann Shannon at Geelong on 25th January, 1871 and on 8th April 1880 he died leaving her with five children and another expected. Around that time Mary Ann McNeil's parents, Michael and Alice Shannon owned property at Yallakool, near Deniliquin. Sometime after 1886 and before his death in 1896, Michael Shannon purchased 'Biambil' ('Biamble') Station near Neilrex. 'Biambil' afterwards passed onto Richard Shannon.

Rex and John McNeil came to the Biamble area with their grandparents, uncles and aunts. They were nephews of Richard and Alexander (Sandy) Shannon of Cobbora, Miss Ann Shannon of 'Kia-Ora', Gladstone Street, Mudgee, Elizabeth Loneragan, wife of James Thomas Loneragan of Portland, and Michael Shannon of 'Belindervale', Tucklan. All of whom, with the exception of Elizabeth Loneragan, are buried at Cobbora. Both Rex and John ran a property near 'Biamble' called 'Lochneil'. In 1988 there was still a property near Neilrex called 'Lochneil', owned by Mr G. G. and Mrs S. A. Mitchell. An old parish map shows that in 1910 John Loneragan held portion 15, in the Parish of Biamble of 66 acres.

It is not known when Rex and John McNeil came to 'Biamble', but they were certainly there on 1st October 1908, for on that day the Mudgee Guardian records:

On Tuesday afternoon 22nd September, 1908 Mr John McNeil, Mr Rex McNeil and a companion were returning home to Biamble, after being to a show, when an unfortunate accident occurred to the former. They were rattling along, when a calf ran in front of the horses, and brought Mr John McNeil's mount down, throwing the rider heavily and rolling on him. He sustained severe injuries - concussion of the brain and a broken nose, besides being severely bruised Dr McCreadie, of Gulgong, was summoned, but owing to a mishap to his motor car he did not reach the sufferer until Wednesday morning. The doctor stayed until Thursday. Mr McNeil's many friends will be pleased to hear that at latest report he was progressing favourably.

It is unknown when the Neilrex Hall was constructed. Approval was received for the appointment of Messrs. L. B. Webb and A. E. Smith to the Neilrex Hall committee in August 1924. In this period the hall was used for local Catholic church services and for numerous dances and social events held over the following years variously in aid of the Roman Catholic church, annual school prizes, protestant church funds, or to raise funds for the hall itself. The hall was free of debt by December 1928.

Themes:	National theme 8. Culture	State theme Leisure	Local theme
Designer:			
Builder:			
Year started:	Year completed:	1924	Circa: Yes
	Box trees around it. It is rectangular in pla end of the hall is a double door. The first s The rear addition contains another window framed and clad in timber weatherboards v stumps and at the centre it appears to be co double hung with two panes per sash. At the	h was substantially extended at some stage. n with a skillion to one side, formerly the su ection of the hall contained a central side do and a shutter on the north eastern elevation with a gable roof clad in corrugated iron. The ollapsing on its foundations. Windows are g he back there are separate 'outhouses' for m ar Roll has been moved to the Mendooran S	upper room. At the entry oor and window each side. n. The building is timber he building is set on timber generally timber framed en and women. The
Physical condition level:			
Physical condition level:	Box trees around it. It is rectangular in pla end of the hall is a double door. The first s The rear addition contains another window framed and clad in timber weatherboards v stumps and at the centre it appears to be co double hung with two panes per sash. At the building is no longer in use and the Honou	n with a skillion to one side, formerly the section of the hall contained a central side do and a shutter on the north eastern elevation with a gable roof clad in corrugated iron. The ollapsing on its foundations. Windows are ghe back there are separate 'outhouses' for m	upper room. At the entry oor and window each side. n. The building is timber he building is set on timber generally timber framed en and women. The ervices Club.

Physical condition: Very Poor; downpipes missing, weatherboard cladding missing in parts, glazing missing, some floor collapse.

SHI number 1390191 Study number Heritage Day 9

Item name: Neilrex Hall

	Location:				Warrumb	ungle
Ì	Archaeological potential level:					
	Archaeological potential Detail: Modification dates:					
	management:	- Continue to maintain.	ncil and conservation advice carry of f this building shall be taken as beir			metres
		Management category	Manageme	nt name		
	Further comments:					
	Criteria a): [Historical significance]					
	Criteria b): [Historical association significance]					
			mple of an early Twentieth Century ad walls with a prominent gabled ro		all building const	ructed
	Criteria d): [Social/Cultural significance]		h level of social significance. It had the Twentieth Century and hosted nu			
	Criteria e): [Research significance]					
	Criteria f): [Rarity]					
	Criteria g): [Representative]	The Neilrex Hall is repres	entative of country halls in small vi	llages built during the ear	ly Twentieth Cen	tury.
]	ntactness/Integrity:					
	References:	Author Roy Cameron	<b>Title</b> Around the Black Stu	mp		<b>Year</b> 1993
	Studies:	Author Hickson & Cameron Peter Duggan	Title Coolah Shire Community Based H Warrumbungle Shire Community		<b>Number</b> Heritage Day 9	<b>Year</b> 2004 2018

This report was produced using the State Heritage Inventory application provided by the Heritage Division, Office of Environment and Heritage

SHI number 1390191 Study number Heritage Day 9

Item name: Neilrex Hall

Location:					Warru	mbungle
Parcels:	Parcel code	<b>Lot number</b> 3	Section number	<b>Plan code</b> DP	<b>Plan number</b> 758761	
Latitude:	-31.722781			Longitude:	149.306887	
Location validity:				Spatial accuracy:		
Map name:				Map scale:		
AMG zone:			Easting:		Northing:	
Listing:	Name		<b>Title</b> Heritage study		Number	<b>ListingDate</b> 08/09/2005
Data entry:	Data first entered:	07/12/2004	Data updated:	28/10/2018	Statu	s: Completed

SHI number 1390191 Study number Heritage Day 9

#### Item name: Neilrex Hall

#### Location:

Warrumbungle

#### Image:



Caption:	Neilrex Hall
Copy right:	B.J. Hickson
Image by:	B.J. Hickson
Image date:	30/11/2004
Image number:	
Image url:	http://www.environment.nsw.gov.au/maritimeheritageapp/resources/Heritage/shi/139/139 0191b1.jpg
Thumbnail url:	http://www.environment.nsw.gov.au/maritimeheritageapp/resources/Heritage/shi/139/t_13 90191b1.jpg



SHI number 1390191 Study number Heritage Day 9

Item name: Neilrex Hall

### Location:

Warrumbungle

Caption:	Neilrex Hall - end view
Copy right:	B.J. Hickson
Image by:	B.J. Hickson
Image date:	30/11/2004
Image number:	
Image url:	http://www.environment.nsw.gov.au/maritimeheritageapp/resources/Heritage/shi/139/139
	0191b2.jpg
Thumbnail url:	http://www.environment.nsw.gov.au/maritimeheritageapp/resources/Heritage/shi/139/t_13
	90191b2.jpg



Caption:	Neilrex Hall, view looking west
Copy right:	Warrumbungle Shire Council
Image by:	Peter Duggan
Image date:	05/12/2017
Image number:	
Image url:	http://www.environment.nsw.gov.au/maritimeheritageapp/resources/Heritage/shi/WebAP P/34516dfe8382b694468bff61bb1025d2335.JPG
Thumbnail url:	http://www.environment.nsw.gov.au/maritimeheritageapp/resources/Heritage/shi/WebAP P/Thumb_test34516dfe8382b694468bff61bb1025d2335.JPG
Image:	

SHI number 1390191 Study number Heritage Day 9

Item name: Neilrex Hall

Location:

Warrumbungle



Caption:	Neilrex Hall, south eastern elevation
Copy right:	Warrumbungle Shire Council
Image by:	Peer Duggan
Image date:	05/12/2017
Image number:	
Image url:	http://www.environment.nsw.gov.au/maritimeheritageapp/resources/Heritage/shi/WebAP P/345a1b12c69963c49439820723e90091e58.JPG
Thumbnail url:	http://www.environment.nsw.gov.au/maritimeheritageapp/resources/Heritage/shi/WebAP P/Thumb_test345a1b12c69963c49439820723e90091e58.JPG
T	

Item name: Neilrex Hall

#### Location:

Warrumbungle

SHI number

1390191 Study number Heritage Day 9



Caption:	Neilrex Hall, interior
Copy right:	Warrumbungle Shire Council
Image by:	Peter Duggan
Image date:	05/12/2017
Image number:	
Image url:	http://www.environment.nsw.g
	P/345061e518941e645fe8e7a

gov.au/maritimeheritageapp/resources/Heritage/shi/WebAP 061e518941e645fe8e7a8f1236e4c68f.JPG

Thumbnail url: http://www.environment.nsw.gov.au/maritimeheritageapp/resources/Heritage/shi/WebAP P/Thumb\_test345061e518941e645fe8e7a8f1236e4c68f.JPG

SHI number 1391182 Study number

Item name: Neilson Park

Location:				Warrumbungle
Address:			Planning:	Northern
Suburb/nearest town:	Coonabarabran 2357			
Local govt area: State: Other/former names:	-		Parish: County:	Coonabarabran Gowen
Area/group/complex:			Group	ID:
Aboriginal area:	Gamilaroi		1	
Curtilage/boundary:				
	Landscape Gr	oup: Parks, Gardens and Trees	Category: Urban	Park
Owner:				
Admin codes:	Со	le 2:	Code 3:	
Current use:	Public Park			
Former uses:	Public Park			
Assessed significance:	Local	Endorsed sig	nificance:	
	The site of Neilson Park has been associated with the development of Coonabarabran since the establishment of George and Henry Cox's Coolabarbyan run in 1836. It was also part of James Weston's original wheat fields that were planted in the 1840s. The park includes a well sunk by Alfred Croxon to provide water to his house he built nearby. It is also associated with the ongoing civic improvement of the town that has occurred since the 1920s. The park also has strong associations with James Weston and Alfred Croxon who were leading figures in the development of Coonabarabran. It has also been named to commemorate the life and civic service of Robert Neilson. It has a high level of local historical and historical association significance.			

The park has a strong presence as part of the northern approaches to the Coonabarabran central business district and is considered to have a high level of local aesthetic significance and a high level of local social significance. It is also considered to have a high local level of rarity and moderate level of representativeness.

SHI number 1391182 Study number

Item name: Neilson Park

Location:

Warrumbungle

	Coonabarabran distric	et in the 1830s. One	oad builder William Co of these runs named Co ded the site of the preser	olabarabyan was estal	blished on the banks of the
	James Weston is credited as being the first agriculturalist in the Coonabarabran district. Weston was an ex-convict who had worked as a ploughman in England. He was assigned to Alexander Busby who held land at Cassilis. Weston and his wife Lucy lived in the Coolah/Cassilis area. Some time after being granted his freedom in 1843 he took over the Coolabarbyan run and began to undertake improvements. Among other things he started cultivating 20 acres of wheat on the southern bank of the Castlereagh River in the area now that now includes Neilson Park. Weston also constructed a water driven flourmill and established the Castlereagh Inn that is credited with being the first building in Coonabarabran. It was located on a site that later became part of Dalgarno Street. In 1856 Weston sold his property to Alfred Croxon who constructed a house on the site of the present Neilson Park and dug a well to supply water to the house.				
	Castlereagh Inn. Neils Neilson & Co. Neilso Neilson & Co. grew to	son demolished the n also constructed a o become one of the trabran community i	in 1870. In partnership v inn and established a ger steam flourmill on the c major business houses on n the late nineteenth cen	neral merchandise sto orner of John and Da of Coonabarabran. No	re that traded as Robert Ilgarno Streets. Robert
		er Park its name had	e present site by the Coo been changed by 1935 t		uncil in June 1928. nour of the role of Robert
			Coonabarabran Rotary C laque that included a brid		vell head over the shaft of
Themes:	<b>National theme</b> 4. Settlement		<b>State theme</b> Towns, suburbs and vil		Local theme
Designer:	Unknown				
Builder:	Various				
Year started:	1928	Year completed:	1999		Circa: No
Physical condition	design feature is an av and lawns. Near the er	enue of mature Plan ntrance to the park is Croxon near this site	uthern bank of the Castle e trees. The park include a well. The shaft of this e. A stone wall and wood onabarabran in 1999.	es stepped landscaped well is the sole rema	d gardens, picnic tables aining element of the
level:					64 7 14 7
rnysical condition:			d condition. Given the h 1840s it is considered to		
Archaeological potential level:					
Archaeological potential Detail: Modification dates:	Ongoing development	and landscaping of	the park.		
management: -		-	n a way that ensures its ed prior to any activity i		

SHI number 1391182 Study number

Item name: Neilson Park

Location:

Warrumbungle

Location:					Warrun	nbungle
Management:	Management cat	egory	Managemen	t name		
Further comments:						
Criteria a): [Historical significance]	George and Henry that were planted is also associated	y Cox's Coolabara in the 1840s. The with the ongoing	ssociated with the developm abyan run in 1836. It was als park includes a well sunk b civic improvement of the to ocal historical significance.	so part of James We y Alfred Croxon to	eston's original when provide water to his	at fields s house. It
[Historical	The park has stron development of C	ng associations wi oonabarabran. It h	th James Weston and Alfred has also been named to communication signifi	nemorate the life an		
Criteria c): [Aesthetic/ Technical significance]			art of the northern approach el of local aesthetic signific		bran central busines	ss district
Criteria d): [Social/Cultural significance]		-	as for many current and form considered to have a moder			o with the
Criteria e): [Research significance]	1840s. It also con archaeological inf	tains an intact wel	e technical/research significa I from that era. It is conside y be significant in the develor research significance.	red to have a high p	ootential to yield	
Criteria f): [Rarity]	The well in Neils rarity.	on Park is a rare s	urviving part of Coonabaral	oran's early infrastr	ucture. It has a high	level of
Criteria g): [Representative]	The park is repres have a moderate 1		constructed in many towns a sentativeness.	and suburbs during	the 1920s and is con	sidered to
Intactness/Integrity:	The park has a hig	h level of integrit	у.			
References:	Author Pickette, J. & Can	npbell, M.	<b>Title</b> Coonabarabran as it wa	s in the beginning		<b>Year</b> 1983
Studies:	<b>Author</b> Ray Christison Peter Duggan		rabran Shire (former) Herita bungle Shire Community Ba	• •	Number	<b>Year</b> 2006 2018
Parcels:	Parcel code	<b>Lot number</b> 1	Section number	<b>Plan code</b> DP	<b>Plan number</b> 1150791	
Latitude:	-31.271794			Longitude: 1	49.27703	
Location validity:			SI	oatial accuracy:		
Map name:				Map scale:		
AMG zone:						

This report was produced using the State Heritage Inventory application provided by the Heritage Division, Office of Environment and Heritage

SHI number 1391182 Study number

#### Item name: Neilson Park

Location:						Warru	mbungle
Listing:	Name		<b>Title</b> Heritage	e study		Number	ListingDate
Data entry:	Data first entered:	14/09/2007		Data updated:	24/10/2018	Statu	s: Completed

SHI number 1391182 Study number

Item name: Neilson Park

Location:

Warrumbungle

Image:



Caption:	Neilson Park, view looking north east along Castlereagh River
Copy right:	Warrumbungle Shire Council
Image by:	Peter Duggan
Image date:	20/11/2017
Image number:	
Image url:	http://www.environment.nsw.gov.au/maritimeheritageapp/resources/Heritage/shi/WebAP P/3457389ae9ae9db452c84730c3dd4a727e2.JPG
Thumbnail url:	http://www.environment.nsw.gov.au/maritimeheritageapp/resources/Heritage/shi/WebAP P/Thumb_test3457389ae9ae9db452c84730c3dd4a727e2.JPG

SHI number 1391182 Study number

Item name: Neilson Park

Location:

Warrumbungle



Caption:	Neilson Park, modern well head, c.2006
Copy right:	Warrumbungle Shire Council
Image by:	Ray Christison
Image date:	
Image number:	
Image url:	http://www.environment.nsw.gov.au/maritimeheritageapp/resources/Heritage/shi/139/139 1182b3.JPG
Thumbnail url:	http://www.environment.nsw.gov.au/maritimeheritageapp/resources/Heritage/shi/139/t_13 91182b3.JPG
Image	

SHI number 1391182 Study number

#### Item name: Neilson Park

#### Location:

Warrumbungle



Caption:	Neilson Park, brass plaque, c.2006
Copy right:	Warrumbungle Shire Council
Image by:	Ray Christison
Image date:	
Image number:	
Image url:	http://www.environment.nsw.gov.au/maritimeheritageapp/resources/Heritage/shi/139/139 1182b4.JPG
Thumbnail url:	http://www.environment.nsw.gov.au/maritimeheritageapp/resources/Heritage/shi/139/t_13 91182b4.JPG
Image:	

SHI number 1391182 Study number

Item name: Neilson Park

Location:

Warrumbungle



Caption:	Neilson Park, view looking northeast at the modern well-head, c.2006
Copy right:	Warrumbungle Shire Council
Image by:	Ray Christison
Image date:	
Image number:	
Image url:	http://www.environment.nsw.gov.au/maritimeheritageapp/resources/Heritage/shi/139/139 1182b2.JPG
Thumbnail url:	http://www.environment.nsw.gov.au/maritimeheritageapp/resources/Heritage/shi/139/t_13 91182b2.JPG
Imaga	

SHI number 1391182 Study number

Item name: Neilson Park

Location:

Warrumbungle



Caption:	Avenue of mature Plane Trees in Neilson Park, looking northeast, c.2006
Copy right:	Warrumbungle Shire Council
Image by:	Ray Christison
Image date:	
Image number:	
Image url:	http://www.environment.nsw.gov.au/maritimeheritageapp/resources/Heritage/shi/139/139 1182b1.JPG
Thumbnail url:	http://www.environment.nsw.gov.au/maritimeheritageapp/resources/Heritage/shi/139/t_13 91182b1.JPG

SHI number 1391185 Study number

Warrumbungle

### Item name: Nurse Taylor's Hospital

Location: 90 Cassilis Street Coonabarabran 2357

	90 Cassilis Street		Planning: Northern
uburb/nearest town:	Coonabarabran 2357		
Local govt area: State:			Parish: Coonabarabran County: Gowen
Other/former names:	Langley Private Hospital		
Area/group/complex:			Group ID:
Aboriginal area:	Gamilaroi		
Curtilage/boundary:			
Item type:	Built	Group: Health Services	Category: Birthing Centre
Owner:			
Admin codes:		Code 2:	Code 3:
Current use:	Private dwelling		
Former uses:	Birthing hospital		
Assessed significance:	Local	Endo	orsed significance:
significance:	of Mary Ellen Taylor and wa intact example of a Interwar decorative features. The building has a high leve	as the birthplace of many local children period Californian Bungalow style dw	rect associations with the midwifery activity n in the early to mid 20th. The building is an velling. It retains many of its original al significance. It also has a moderate level of
<ul> <li>Historical notes</li> <li>Historical association and technical/research significance, rarity, representativeness and integrity</li> <li>Historical notes</li> <li>Nurse Taylor's Hospital was an institution in Coonabarabran for decades. Mary Ellen Taylor one of s</li> <li>of provenance:</li> <li>children of Catherine Jane Taylor (nee Pearson) and Mark Taylor who farmed in the Bugaldie district</li> <li>late 19th century. She was born on 31 July 1883 and died on 3 April 1978.</li> </ul>			
	Nurse Taylor's Hospital was children of Catherine Jane T	an institution in Coonabarabran for de aylor (nee Pearson) and Mark Taylor	ecades. Mary Ellen Taylor one of seven who farmed in the Bugaldie district during the
	Nurse Taylor's Hospital was children of Catherine Jane T late 19th century. She was b	an institution in Coonabarabran for d aylor (nee Pearson) and Mark Taylor orn on 31 July 1883 and died on 3 Apr	ecades. Mary Ellen Taylor one of seven who farmed in the Bugaldie district during the
	Nurse Taylor's Hospital was children of Catherine Jane T late 19th century. She was b The existing house was conso occupied. The style and materials of the mid 1920s. The walls of the referred to as 'fibro'. This m firms such as Wunderlich Pt	an institution in Coonabarabran for de aylor (nee Pearson) and Mark Taylor v orn on 31 July 1883 and died on 3 Apr structed behind an earlier building that the cottage suggest a construction date be cottage are clad inside and out with co- laterial was imported into Australia fro y Ltd Sydney and James Hardie & Co	ecades. Mary Ellen Taylor one of seven who farmed in the Bugaldie district during the ril 1978. was demolished after the fibro building was between the latter years of World War I and the ompressed asbestos fibre sheet, commonly om 1903 and was manufactured locally by in Melbourne from 1917. It was heavily
	Nurse Taylor's Hospital was children of Catherine Jane T late 19th century. She was b The existing house was conso occupied. The style and materials of the mid 1920s. The walls of the referred to as 'fibro'. This m firms such as Wunderlich Pt promoted by manufacturers ant proof and durable'. Following an accident after	an institution in Coonabarabran for de aylor (nee Pearson) and Mark Taylor v orn on 31 July 1883 and died on 3 Apr structed behind an earlier building that the cottage suggest a construction date be cottage are clad inside and out with co- laterial was imported into Australia fro y Ltd Sydney and James Hardie & Co as a material that cold be easily installe	ecades. Mary Ellen Taylor one of seven who farmed in the Bugaldie district during the ril 1978. was demolished after the fibro building was between the latter years of World War I and th ompressed asbestos fibre sheet, commonly om 1903 and was manufactured locally by in Melbourne from 1917. It was heavily ed, and was 'economical, fire retardant, white e Taylor's mother Catherine moved into
of provenance:	Nurse Taylor's Hospital was children of Catherine Jane T late 19th century. She was b The existing house was conso occupied. The style and materials of the mid 1920s. The walls of the referred to as 'fibro'. This m firms such as Wunderlich Pt promoted by manufacturers ant proof and durable'. Following an accident after Coonabarabran to live with 1 The hospital had closed by 1 government for the construct	an institution in Coonabarabran for de aylor (nee Pearson) and Mark Taylor v orn on 31 July 1883 and died on 3 Apr structed behind an earlier building that the cottage suggest a construction date be cottage are clad inside and out with co- traterial was imported into Australia fro y Ltd Sydney and James Hardie & Co as a material that cold be easily install the death of her husband in 1903 Nurse her daughter at the birthing hospital wl 951 when the Coonabarabran Hospita	ecades. Mary Ellen Taylor one of seven who farmed in the Bugaldie district during the ril 1978. was demolished after the fibro building was between the latter years of World War I and th ompressed asbestos fibre sheet, commonly om 1903 and was manufactured locally by in Melbourne from 1917. It was heavily ed, and was 'economical, fire retardant, white e Taylor's mother Catherine moved into
of provenance:	Nurse Taylor's Hospital was children of Catherine Jane T late 19th century. She was b The existing house was conso occupied. The style and materials of the mid 1920s. The walls of the referred to as 'fibro'. This m firms such as Wunderlich Pt promoted by manufacturers ant proof and durable'. Following an accident after to Coonabarabran to live with 1 The hospital had closed by 1	an institution in Coonabarabran for de aylor (nee Pearson) and Mark Taylor v orn on 31 July 1883 and died on 3 Apr structed behind an earlier building that the cottage suggest a construction date be cottage are clad inside and out with co- traterial was imported into Australia fro y Ltd Sydney and James Hardie & Co as a material that cold be easily install the death of her husband in 1903 Nurse her daughter at the birthing hospital wl 951 when the Coonabarabran Hospita	ecades. Mary Ellen Taylor one of seven who farmed in the Bugaldie district during the ril 1978. was demolished after the fibro building was between the latter years of World War I and the ompressed asbestos fibre sheet, commonly om 1903 and was manufactured locally by in Melbourne from 1917. It was heavily ed, and was 'economical, fire retardant, white e Taylor's mother Catherine moved into here she lived until her death in 1938. I Board was undertaking representations to

Warrumbungle

### Item name: Nurse Taylor's Hospital

Location:	90	Cassilis Street	Coonabarabran 2357

			-
Year started:	Year completed:	1925	Circa: Yes
Physical description:	The building is a fine Californian Bungalo wainscotting suggest construction in the ea	w era house. Internal features such as mantelp arly 1920s.	ieces, cornices and
Physical condition level:	and the building is topped with a corrugate unusual glazing pattern. Upper sashes have	set on stumps. Walls are clad inside and out wi ed iron roof. Windows have double hung timbe e three lights and lower sashes two lights.	
Physical condition: Archaeological potential level:		condition for its age.	
Recommended management:	The side verandah has been partially enclo The brick curtain wall beneath the front of The building should be managed in a way t The ongoing management of the building si	the verandah has been reconstructed in moder hat ensures its ongoing structural and aesthetic hould focus on maintenance of the existing fab Replacement of building fabric, if required, sh	t integrity. The integrity of the integr
Management:	Management category	Management name	
Further comments:			
Criteria a): [Historical significance]		s hospital was the most prominent birthing hos birthplace of many local children in the early ince.	-
	Nurse Taylor's hospital has direct associati moderate level of local historical associatio	ons with the midwifery activity of Mary Ellen on significance.	Taylor. It has a
	e ,	erwar period California Bungalow style dwelli It has a high level of local aesthetic significan	e ;
Criteria d): [Social/Cultural significance]	As an expression of the development of Co local children, Nurse Taylor's Hospital has	boonabarabran in the mid 20th century, and the s a high level of local social significance.	birthplace of many
Criteria e): [Research significance]	The building is an interesting example of a have a moderate level of local technical/res	building constructed during the Inter-War persearch significance.	iod. It is considered to
Criteria f): [Rarity]	The building considered to have a modera	te local level of rarity.	
Criteria g): [Representative]		tative of residential buildings constructed in Co moderate local level of representativeness.	oonabarabran in the

SHI number 1391185 Study number

### Item name: Nurse Taylor's Hospital

Location: 90 Cassilis Street Coonabarabran 2357

Warrumbungle

Intactness/Integrity: Nurse Taylor's private hospital has a moderate level of integrity.

References:	Author Pickette, J. & Cam Taylor, H. Coonabarabran Hc	-	<b>Title</b> Coonabarabran as it w Taylor Family History Minutes	6 6	3	<b>Year</b> 1983 1951
Studies:		Title Coonabara	bran Shire (former) Her ngle Shire Community I	e ,	<b>Number</b> dy	<b>Year</b> 2006 2018
Parcels:	<b>Parcel code</b> LOT	Lot number B	Section number	<b>Plan code</b> DP	<b>Plan number</b> 376840	
Latitude: Location validity:	-31.27448		5	Longitude: Spatial accuracy:	149.28193	
Map name:				Map scale:		
AMG zone:			Easting:		Northing:	
Listing:	Name		T <b>itle</b> Heritage study		Number	ListingDate
Data entry:	Data first entered:	15/09/2007	Data updated:	15/10/2018	Statu	s: Completed

SHI number 1391185 Study number

### Item name: Nurse Taylor's Hospital

Location: 90 Cassilis Street Coonabarabran 2357

Warrumbungle

#### Image:



Caption:	Nurse Taylor's Hospital
Copy right:	Warrumbungle Shire Council
Image by:	Peter Duggan
Image date:	07/12/2017
Image number:	
Image url:	http://www.environment.nsw.gov.au/maritimeheritageapp/resources/Heritage/shi/WebAP P/345007516ddc83a41fc8ab7d68f9ec6d281.JPG
Thumbnail url:	http://www.environment.nsw.gov.au/maritimeheritageapp/resources/Heritage/shi/WebAP P/Thumb_test345007516ddc83a41fc8ab7d68f9ec6d281.JPG

SHI number 1391185 Study number

### Item name: Nurse Taylor's Hospital

Location: 90 Cassilis Street Coonabarabran 2357

Warrumbungle



Caption:	Nurse Taylor's Hospital, looking south east
Copy right:	Warrumbungle Shire Council
Image by:	Ray Christison
Image date:	
Image number:	
Image url:	http://www.environment.nsw.gov.au/maritimeheritageapp/resources/Heritage/shi/139/139 1185b1.JPG
Thumbnail url:	http://www.environment.nsw.gov.au/maritimeheritageapp/resources/Heritage/shi/139/t_13 91185b1.JPG

SHI number 1390170 Study number Heritage Day 7

Warrumbungle

### Item name: Oakey Creek Homestead Site Only

Location: 6072 Black Stump Way Coolah 2843

Address:	6072 Black Stump Way		Planning: Northern
Suburb/nearest town:	Coolah 2843		
Local govt area: State: Other/former names:			Parish: County:
Area/group/complex:			Group ID:
Aboriginal area:	Gamilaroi		
Curtilage/boundary:			
Item type:	Built	Group: Farming and Grazing	Category: Other - Farming & Grazing
Owner:			
Admin codes:		Code 2:	Code 3:
Current use:	Site only		
Former uses:	Homestead complex		
Assessed significance:	Local	Endorse	ed significance:
	early and successful settlers in t	in connection with the former homeste the district. James Mair Allison was an ndustry of Merino sheep, a hotelier and	
	The site domonstrates the consi	derable abange that ean result in the ris	a and dealing of such a familias interasts

The site demonstrates the considerable change that can result in the rise and decline of such a families interests, and the changing patterns of settlement and activity in the country.

SHI number 1390170 Study number Heritage Day 7

#### Item name: Oakey Creek Homestead Site Only

Location: 6072 Black Stump Way Coolah 2843

Warrumbungle

Historical notes Land in the vicinity of Oakey Greek, 24kms, north of Coolah, off the Gunnedah Road was taken up as a run by of provenance: Alexander and William Busby in the 1830's. On the 9th of February, 1851 the run was transferred to William Allison who brought Matthew Allison in as a partner. Prior to 1853 James Mair Allison became the owner of the run. Besides developing the property, James began to cater for the travelling public. First he established a blacksmith shop and then a wayside inn. The first Government geologist (Stutchbury) stayed at the inn on 25th January, 1843 and recorded that at the Allison's they quarry a good building stone and manufacture some fine grindstones from it. The local limestone was suitable for mortar and plastering. Stutchbury regretted his second stay at the inn as one of his employees imbibed too much and when placed upon the waggon to travel north kept failing off, and finally he was left at the side of the road until he sobered up.

By 1866 the population at the Oakey Creek settlement had grown to 40 persons, while the nearest village Coolah had only reached 60 inhabitants. The NSW Gazetteer for this year refers to the settlement as a village with a hotel called the 'Blacksmith Arms', a store, and a blacksmith shop. Communication with Dubbo was by horse and dray only. There was a coach service to Gunnedah and then on to Tamworth.

An article in the Sydney Mail of 26th May 1888 supplies the following description of the Oakey Creek Homestead:

'The homestead is built roomy and well furnished, and standing on piles, admits of a commodious cellar and neat pantry and dairy being formed underneath, The latter conveniences like the homestead itself, possess ventilations of the highest order, whilst being free from dampness associated with underground apartments.

A William's windmill on a well 20 feet deep, and which holds 20,000 gallons and flower garden, and a beautiful fountain in the garden is supplied with water. The water flows back from the fountain through pipes to the tank, so not a drop of water goes to waste. It is rarely in the country that ones sees the water supply so well regulated as at Oakey Greek.

A conservatory, bush house, fernery, are in the course of construction, and a vegetable garden and vineyard is being formed. It is intended to surround the latter with a hawthorne hedge, and plant ornamental trees along the slope of the hill.

Substantiality and neatness of construction are the chief features of the stalls. These are 14 feet by 10 feet, divided into four stables, or rather loose boxes, with a separate door to each with the chaff house and harness room at either end.'

A representative of the Sydney Mail visited the area and in his article dated 28th September, 1904 recorded this description of Oakey Creek Station:

'Oakey Creek, one of the most valuable pastoral estates in the Coonabarabran district. 15 miles north of Coolah, and 50 miles south of Gunnedah, is owned by James M. Allison. The estate consists of 40,000 acres of freehold land of the best description, highly improved, and amply watered by Oakey Creek, a dozen wells, with windmills, engine and pumps, as well as several dams.

The homestead is very prettily situated on a good rise yet well sheltered from severe winds and commands a grand view of the magnificent valleys and hills in the distance. Acetylene gas lights the homestead and there is a telephone connection to Coolah.

The woolshed is a very large and well-built structure, over 200 feet long, fitted with 24 shearing machines, and usually holds 2,000 sheep under cover. The woolroom is capable of holding 300 bales, has every convenience for the proper handling of the clip. It has a fine elevated stage for loading wool onto the waggons.'

James Mair Allison, born in 1827, died in 1904. His son James McIntosh Allison, born in 1860, then became the owner of Oakey Creek Station. James McIntosh died in 1936 and besides still holding Oakey Creek Station had acquired Coomoo Coomoo Station on the Liverpool Plains in addition to interests an properties in Queennsland. At the time of his death he was survived by his widow Jessie McMaster, three sons and two daughters. His sons resided for some time at Oakey Creek, having been left subdivided portions of the Oakey Creek Station. His sons

SHI number 1390170 Study number Heritage Day 7

#### Item name: Oakey Creek Homestead Site Only

Location: 6072 Black Stump Way Coolah 2843

Warrumbungle

were Clyde, Hamilton McMaster and James Gordon. Daughters were Marjorie Torrens who married James Hamilton Traill of Tuwinga property near Pandora Pass and Margaret Phyllis who married Lindsay Cowdery of Tindaroo in the Nundle district.

Oakey Creek homestead was completely destroyed by fire on 24th November, 1974 when the property was owned by S.& M. Fox Investments Pty. Ltd. During this ownership all of the old outbuildings were dismantled.

'Oakey Creek' used to employ permanently about 40 men - fencers, ringbarkers, stockmen and a lot of casual burr cutters - about 20 in a gang. The managers from about 1910 were Mr G. Wigan to 1914, Mr J. Kerr to 1924 and Mr Clyde Allison to 1930. Then the property was divided. Ham Allison received 'Oakey Creek', Clyde 'Stravon' and 'Kerrawa' and Gordon, 'Wyeela'. Mrs Trail received 'Comoo-Comoo' which is still in their possession.

The late R.A. Stevenson of 'Eden Moor', Gunnedah Road supported Mr Tuckey's statement in respect of James Allison's generosity towards swagmen. He commenced the practice of supplying free bed and breakfast to those on the track in appreciation of the assistance swagmen had given him in fighting and stopping a bush fire that threatened the homestead. Unfortunately there were no swaggies passing by when the old vacant homestead went up inflames in the 1970's.

Laurie Nelson of Yagoona, worked as a 'horsetailer' at 'Bomera' and 'Oakey Creek'. A 'horsetailer' rounded up the horses for a team change when the mail coach arrived at its stopover. Nelson said that James Allison came to Australia as a blacksmith about the same time as his grandfather McDonald, who was a shepherd with the McMasters .

#### James Mair Allison (1827-1904)

James Mair Allison died aged 77 years. 'The Muff' in the Mudgee Guardian, 27th December 1904, wrote: 'It was with very deep regret that I heard of the death of Mr James Mair Allison, of Oakey Creek, on 3rd December, 1904 and whom I have known for the last 48 years. Now, if my memory has not played me falsely, and I don't believe it has, the late Mr J. M. Allison went to reside at Oakey Creek in the year 1856, and from that year right up to the day of his decease he has been a most enterprising and successful man in all his undertakings. The hotel and store which he opened, and conducted for so many years, was through good management a perfect source of wealth to him. He then added to those fine pastures of Oakey Creek the famous pure merino sheep from the Mudgee flocks, and as far as I know, he has stuck to that string of good blood ever since, and at different times commanding the top price for his clip in the Sydney market.'

Themes:	<b>National theme</b> 4. Settlement		State theme Accommodation	Local theme
	9. Phases of Life		Persons	
	3. Economy		Transport	
Designer:	James Allison			
Builder:				
Year started:	1888	Year completed:		Circa: Yes
r r	-	e and fruit trees, a sto		nd and fountain base, various tree plantings 1 part of the once 'commodious' cellar, a
Physical condition level:				
Physical condition: Archaeological potential level:	2			
Archaeological potential Detail:				

Date: 24/10/2018

Phys

This report was produced using the State Heritage Inventory application provided by the Heritage Division, Office of Environment and Heritage

SHI number 1390170 Study number Heritage Day 7

Item name:	Oakey Creek He	omestead Site On	ıly			
Location:	6072 Black Stump	Way Coolah 2843	3		Warrum	oungle
Modification dates:	Major fire -1965	detroyed the homes	tead.			
	possible the place may exist and if po	should be able to de	there are no management str steriorate at its own natural r maintained to stop large an place's bistory.	ate. In some cases		
Management:	Management cate		Management n	ame		
Further comments:						
Criteria a): [Historical significance]						
Criteria b): [Historical association significance]	Local significance	for its association v	with the Allison family.			
Criteria c): [Aesthetic/ Technical significance]						
Criteria d): [Social/Cultural significance]						
Criteria e): [Research significance]						
Criteria f): [Rarity]						
Criteria g): [Representative]						
Intactness/Integrity:						
References:	Author Roy Cameron Roy Cameron and	Kathielyn Job	<b>Title</b> Oakey Crek Homestead an Around the Black Stump	nd ruins		<b>Year</b> 2005 1990
Studies:	Author Hickson & Camer Peter Duggan		ire Community Based Herita ngle Shire Community Base		<b>Number</b> Heritage Day 7	<b>Year</b> 2004 2018
Parcels:	Parcel code	Lot number 2	Section number	<b>Plan code</b> DP	<b>Plan number</b> 819082	
Latituda:	-31.61685			Longitude: 149	9 758856	

This report was produced using the State Heritage Inventory application provided by the Heritage Division, Office of Environment and Heritage

Full report

Warrumbungle

### Item name: Oakey Creek Homestead Site Only

Location: 6072 Black Stump Way Coolah 2843

Location validity:		S	Spatial accuracy:		
Map name:			Map scale:		
AMG zone:		Easting:	Nort	thing:	
Listing:	Name	<b>Title</b> Heritage study	Ν		ListingDate 18/09/2005
Data entry:	Data first entered: 16/2	11/2004 Data updated: 2	24/10/2018	Status:	Completed

Date: 24/10/2018 Full report
This report was produced using the State Heritage Inventory application provided by the Heritage Division, Office of Environment and Heritage

SHI number 1390170 Study number Heritage Day 7

Item name: Oakey Creek Homestead Site Only


Location: 6072 Black Stump Way Coolah 2843

Warrumbungle

#### Image:



Caption:Stone wall retaing wall or part of a cellar?Copy right:B.J. HicksonImage by:B.J. HicksonImage date:09/11/2004Image unl:http://www.environment.nsw.gov.au/maritimeheritageapp/resources/Heritage/shi/139/139<br/>0170b1.jpgThumbnail url:http://www.environment.nsw.gov.au/maritimeheritageapp/resources/Heritage/shi/139/t\_13<br/>90170b1.jpg



SHI number 1390170 Study number Heritage Day 7

Warrumbungle

### Item name: Oakey Creek Homestead Site Only

Location: 6072 Black Stump Way Coolah 2843

Caption:	Oakey Creek Homestead site only - tree plantings.
Copy right:	B.J. Hickson
Image by:	B.J. Hickson
Image date:	09/11/2004
Image number:	
Image url:	http://www.environment.nsw.gov.au/maritimeheritageapp/resources/Heritage/shi/139/139
	0170b2.jpg
Thumbnail url:	http://www.environment.nsw.gov.au/maritimeheritageapp/resources/Heritage/shi/139/t_13 90170b2.jpg

Image:



Caption: Fountain ruins in the garden area of the site of Oakey Creek Homestead.

Copy right:	B.J. Hickson
Image by:	B.J. Hickson
Image date:	09/11/2004
Image number:	
Image url:	http://www.environment.nsw.gov.au/maritimeheritageapp/resources/Heritage/shi/139/139
	0170b3.jpg
Thumbnail url:	http://www.environment.nsw.gov.au/maritimeheritageapp/resources/Heritage/shi/139/t_13
	90170b3.jpg

SHI number 1390170 Study number Heritage Day 7

### Item name: Oakey Creek Homestead Site Only

Location: 6072 Black Stump Way Coolah 2843

Warrumbungle



Caption:	Oakey Creek Homestead 1904 courtesy of General Reference Library State Library of NSW
Copy right:	State Library of NSW
Image by:	
Image date:	
Image number:	
Image url:	http://www.environment.nsw.gov.au/maritimeheritageapp/resources/Heritage/shi/139/139 0170b4.jpg
Thumbnail url:	http://www.environment.nsw.gov.au/maritimeheritageapp/resources/Heritage/shi/139/t_13 90170b4.jpg

SHI number 1390170 Study number Heritage Day 7

### Item name: Oakey Creek Homestead Site Only

Location: 6072 Black Stump Way Coolah 2843

Warrumbungle



Caption:	Oakey Creek Homestead Site Only
Copy right:	Warrumbungle Shire Council
Image by:	Peter Duggan
Image date:	14/02/2018
Image number:	
Image url:	http://www.environment.nsw.gov.au/maritimeheritageapp/resources/Heritage/shi/WebAP
	P/3451270b9f4ba1f4b0383262d91156ecfa2.JPG

P/3451270b9f4ba1f4b0383262d91156ecfa2.JPG Thumbnail url: http://www.environment.nsw.gov.au/maritimeheritageapp/resources/Heritage/shi/WebAP P/Thumb\_test3451270b9f4ba1f4b0383262d91156ecfa2.JPG

SHI number 1390034 Study number Heritage Day 7

Warrumbungle

### Item name: Oakey Creek Private Cemetery

Location: 6072 Black Stump Way Coolah 2844

Address:	6072 Black Stump Way			Planning	: Northern
Suburb/nearest town:	Coolah 2844				
Local govt area: State:	-				: Napier : Napier
Other/former names:					
Area/group/complex:				Grou	p ID:
Aboriginal area:	Gamilaroi				
Curtilage/boundary:					
Item type:	Landscape	Group:	Cemeteries and Burial Sites	Category: Othe	r - Cemeteries/Burial Sites
Owner:					
Admin codes:		Code 2:		Code 3:	
Current use:	Private Cemetery				
Former uses:	Private Cemetery				
Assessed significance:	Local Endorsed significance:				
	This place is significant locally in connection with the Allison family, who were early and successful settlers in the district. The cemetery is aesthetically significant as an excellent example of small, walled cemetery.				

This is a rare example of a walled family cemetery.

SHI number 1390034 Study number Heritage Day 7

#### Item name: Oakey Creek Private Cemetery

Location: 6072 Black Stump Way Coolah 2844

Warrumbungle

Historical notes It is obvious that the site of the existing cemetery was selected in the later half of the 1850s for the first burial of provenance: was that of James Allison who died on 24th June, 1857. He was the son of James Mair and Jane Torrens Allison. Although no actual record exits it is thought that the magnificent stone wall around the cemetery would have been constructed at the beginning of the 1900's when James Mair died in 1904 and his wife Jane Torrens passed away the following year.

All persons with headstones or plaques in the cemetery are Allison or relatives of the Allison family. The two young children whose grave is indicated by a plaque are Agnes Harriet Beecher Stowe Allison who died on 15th January, 1866, aged 7 years and 1 month and Jane Ellen Allison who died 5 days later, aged 8 months and 20 days. The last burial within the walled area was that of Florence Francis Allison, nee Holloway, who was the widow of James Gordon Allison and daughter of F.J. Holloway, one time superintendent of the well-known AA Company and the Peel River Land and Mineral Company.

It has been said that persons other than members of the Allison family are buried in the Oakey Creek stone-wall cemetery, but there is no concrete evidence to bear out this assertion. However, in view of the large number of people that worked on the Station over the years ,there is a possibility that some of the domestic staff, grooms, ostlers, shepherds and station workers etc., could be buried in the cemetery or its vicinity on some parts of the property.

Access to the cemetery is through private property by a firm track less than one kilometre in length, off the Gunnedah Road. One burial created a little problem when the undertaker and clergyman were unaware of the access to the cemetery. They thought that the nearby Kerrawah Road was the closest access. As consequence the heavy casket had to be carried across a near kilometre of damp black soil plain, then over a slow flowing Oakey Creek.

James Mair Allison, born in 1827, died in 1904. His son James McIntosh Allison, born in 1860, then became the owner of Oakey Creek Station. James McIntosh died in 1936 and besides still holding Oakey Creek Station had acquired Coomoo Coomoo Station on the Liverpool Plains in addition to interests an properties in Queennsland. At the time of his death he was survived by his widow Jessie McMaster, three sons and two daughters. His sons resided for some time at Oakey Creek, having been left subdivided portions of the Oakey Creek Station. His sons were Clyde, Hamilton McMaster and James Gordon. Daughters were Marjorie Torrens who married James Hamilton Traill of Tuwinga property near Pandora Pass and Margaret Phyllis who married Lindsay Cowdery of Tindaroo in the Nundle district.

Themes:	<b>National theme</b> 9. Phases of Life		State theme Birth and Death	Local theme
	9. Phases of Life		Persons	
	8. Culture		Creative endeavour	
	4. Settlement		Towns, suburbs and villages	
Designer:				
Builder:				
Year started:	1857	Year completed:		Circa: No

SHI number 1390034 Study number Heritage Day 7

Warrumbungle

#### Item name: Oakey Creek Private Cemetery

Location: 6072 Black Stump Way Coolah 2844

Physical description: This cemetery is in excellent condition having been recently restored. It has two parts. One is enclosed by a stone wall, and beside it another section enclosed with a metal fence with concrete posts, pipe rail and rolled top mesh infill. This section contains three 'bed style' terrazzo ledger graves, with marble head-plates containing a memoriam that read: Edna C. Allison, born in India, and passed away in Sydney on the 5th March 1964, and Hamilton McMaster Allison who was born in Sydney 26th /2/1904 and died in Sydney on the 28/8/1972, and the third grave of Marcella C.D.Cou Allison born in Holly Michigan, USA and passed away at Coolah on 15th July 1942. The other section of the cemetery is enclosed in a stone wall of coursed and dressed local stone approximately 1800mm high with a castellated top course. Entry is through a heavy wrought iron hinged gate. It contains seven headstones or memorials, plus two additional grave markers. The most prominent headstones are two tall marble obelisks commemorating 'James Mair Allison, born at Strathhaven Scotland, died 3/12/1904' and 'Jane Torrens Allison born at Edinburgh Scotland and died at Oakey Creek 10/6/1904'. Both monuments were crafted by J. Cunningham of Sydney. Beside these obelisks there are three bed style ledgers in terrazzo. One to 'Margaret Ann Allison, Born in Coolah and died at Oakey Creek, 23rd Sept 1936 and aged 84 years' and 'James Macintosh Allison, born Oakey Creek, died Coomoo Coomoo 26th July 1876 aged 76' and 'Jessie Allison born Weetalibah, died Coomoo Coomoo 23rd Feb 1949 aged 80 years. A further two standing headstone, one within a small wrought iron fence railing, a round head: 'sacred to the memory of Laura Jane Grant, died Nov. 8th 1859 aged 22' and a verse. The headstone was crafted by H. Sherwood. The last of the headstones is also rounded at the head and decoratively carved. It is the grave of a child; 'James Allison, the eldest son of James and Jane Allison, born 24th June 1857 and died 22nd July 1857'. This is the earliest of the marked graves. There are then two further monuments of polished black granite with gold writing to James Gordon and Florence Frances (Nee Holloway) Allison. And finally another small monument which has a plaque that reads 'two children are here in this corner, the marks are lost'. Physical condition Good level: **Physical condition:** Archaeological potential level: Archaeological potential Detail: **Modification dates:** Recommended - Continue to maintain. management: Management: Management category Management name **Further comments:** Criteria a): [Historical significance] Criteria b): Local associative significance for its connection with the Allison family, who were early and successful settlers [Historical in the district. association significance]

SHI number 1390034 Study number Heritage Day 7

### Item name: Oakey Creek Private Cemetery

Peter Duggan

Location: 6072 Black Stump Way Coolah 2844

Warrumbungle

2018

Criteria c):					
[Aesthetic/					
Technical					
significance]					
Criteria d):					
[Social/Cultural					
significance]					
Criteria e):					
[Research					
significance]					
Criteria f):	A rare example of a wa	lled family ce	emetery.		
[Rarity]					
Criteria g):					
[Representative]					
Intactness/Integrity:					
References:	Author		Title		Year
Keterences.	Roy Cameron and kathie	lvn Iob	'Around the black stump'		1990
	Roy Cameron	1y11 900	Oakey Creek homestead ruins and priva	ata camatary	2005
	Noy Cameron		Gakey creek noniesteau runis and priva	are confictery	2005
Studies:	Author	Title		Number	Year
	Hickson & Cameron	Coolah Sh	ire Community Based Heritage Study	Heritage Day 7	2004

Parcels:	Parcel code	<b>Lot number</b> 2	Section number	<b>Plan code</b> DP	<b>Plan number</b> 819082	
Latitude:	-31.615489			Longitude:	149.762128	
Location validity:				Spatial accuracy:		
Map name:				Map scale:		
AMG zone:			Easting:		Northing:	
Listing:	Name		<b>Title</b> Heritage study		Number	<b>ListingDate</b> 08/09/2005
Data entry:	Data first entered:	11/01/2001	Data updated:	12/10/2018	Statu	s: Completed

Warrumbungle Shire Community Based Heritage Study

SHI number 1390034 Study number Heritage Day 7

### Item name: Oakey Creek Private Cemetery

Location: 6072 Black Stump Way Coolah 2844

#### Warrumbungle

#### Image:



<b>Caption:</b>	Oakey Creek Private Cemetery - Obelisk monuments to James and Jane Allison
Copy right:	B.J. Hickson
Image by:	B.J. Hickson
Image date:	09/11/2004
Image number:	
Image url:	http://www.environment.nsw.gov.au/maritimeheritageapp/resources/Heritage/shi/139/139 0034b1.jpg
Thumbnail url:	http://www.environment.nsw.gov.au/maritimeheritageapp/resources/Heritage/shi/139/t_13 90034b1.jpg
_	

SHI number 1390034 Study number Heritage Day 7

Page 6 of 9

### Item name: Oakey Creek Private Cemetery

Location: 6072 Black Stump Way Coolah 2844

Warrumbungle



Caption:	Oakey Creek Private Cemetery
Copy right:	B.J. Hickson
Image by:	B.J. Hickson
Image date:	09/11/2004
Image number:	
Image url:	http://www.environment.nsw.gov.au/maritimeheritageapp/resources/Heritage/shi/139/139 0034b2.jpg
Thumbnail url:	http://www.environment.nsw.gov.au/maritimeheritageapp/resources/Heritage/shi/139/t_13 90034b2.jpg
-	

SHI number 1390034 Study number Heritage Day 7

### Item name: Oakey Creek Private Cemetery

Location: 6072 Black Stump Way Coolah 2844

Warrumbungle



Caption: The resting place for baby James Allison.

	······································
Copy right:	B.J. Hickson
Image by:	B.J. Hickson
Image date:	09/11/2004
Image number:	
Image url:	http://www.environment.nsw.gov.au/maritimeheritageapp/resources/Heritage/shi/139/139
	0034b3.jpg
Thumbnail url:	http://www.environment.nsw.gov.au/maritimeheritageapp/resources/Heritage/shi/139/t_13
	90034b3.jpg

SHI number 1390034 Study number Heritage Day 7

### Item name: Oakey Creek Private Cemetery

Location: 6072 Black Stump Way Coolah 2844

Warrumbungle



Caption:	Oakey Creek Private Cemetery - Stone wall enclosure to the Allison memorials.
Copy right:	B.J. Hickson
Image by:	B.J. Hickson
Image date:	09/11/2004
Image number:	
Image url:	http://www.environment.nsw.gov.au/maritimeheritageapp/resources/Heritage/shi/139/139
Thumbnail url:	0034b4.jpg http://www.environment.nsw.gov.au/maritimeheritageapp/resources/Heritage/shi/139/t_13 90034b4.jpg



Caption: Oakey Creek Private Cemetery Area Copy right: B.J. Hickson Image by: B.J. Hickson

SHI number 1390034 Study number Heritage Day 7

Warrumbungle

### Item name: Oakey Creek Private Cemetery

Location: 6072 Black Stump Way Coolah 2844

**Image date:** 09/11/2004

Image number:	
Image url:	http://www.environment.nsw.gov.au/maritimeheritageapp/resources/Heritage/shi/139/139
	0034b5.jpg
Thumbnail url:	http://www.environment.nsw.gov.au/maritimeheritageapp/resources/Heritage/shi/139/t_13
	90034b5.jpg

#### Image:



Caption:	Oakey Creek Private Cemetery
Copy right:	Warrumbungle Shire Council
Image by:	Peter Duggan
Image date:	14/02/2018
Image number:	
Image url:	http://www.environment.nsw.gov.

rl: http://www.environment.nsw.gov.au/maritimeheritageapp/resources/Heritage/shi/WebAP P/34551295b7a80b44a8ab1a9acba35b815f5.JPG

Thumbnail url: http://www.environment.nsw.gov.au/maritimeheritageapp/resources/Heritage/shi/WebAP P/Thumb\_test34551295b7a80b44a8ab1a9acba35b815f5.JPG

SHI number 1391186 Study number

### Item name: Oakleigh

Location: (	608 Warkton Road Warkton 2357		Warrumbungle	
Address:	608 Warkton Road	Planning:	Northern	
Suburb/nearest town:	Warkton 2357			
Local govt area:	Warrumbungle	Parish:	Tannabar	
State:	NSW	County:	Gowen	
Other/former names:				
Area/group/complex:		Group	ID:	
Aboriginal area:	Gamilaroi			
Curtilage/boundary:				
Item type:	Built Group:	Farming and Grazing Category: Home	estead Complex	
Owner:				
Admin codes:	Code 2:	Code 3:		
Current use:	Pastoral station			
Former uses:	Pastoral station			
Assessed significance:	Local	Endorsed significance:		
	Sitting on the banks of Belar Creek Oakleigh consists of a coherent collection of early to mid 20th century pastoral structures. The buildings represent rural building styles of the period 1895 to 1930 and contain evidence of many social and technical innovations. Oakleigh has direct associations with the early settlement of the Belar Creek district. The property also demonstrates the phases of development of pastoral properties in the 20th century associated with changes in the fortunes of the wool industry. The property has direct associations with the Knight family who were early settlers of the Belar Creek district and associations with Sydney real estate family the Raines.			

and a high level of representativeness and integrity.

SHI number 1391186 Study number

#### Item name: Oakleigh

Location: 608 Warkton Road Warkton 2357

Warrumbungle

Historical notes The Belar Creek area was first settled by Europeans in the 1830s. William Hayes, the first squatter in the area of provenance: employed 10 convicts and free men in this period. During the latter part of the 19th century parts of the valley changed hands a number of times. Tannabar, in the upper end of the valley, was leased by John Knight from 1860. The area was subdivided for closer settlement in the 1880s. During the 20th century many of the smaller blocks were combined into larger holdings. This has resulted in a drop in the total population of the valley which appears to have peaked at the beginning of the 20th century.

The following notes were prepared as part of the Warkton Bi-centennial Project:

"Oakleigh' was owned by Arthur G. Knight, son of John and Louisa, from 1890 – 1924. On a map of 1877, Portions 50 & 52 (90 acres) belonged to A.G. Cross. Arthur married in 1900, and he and his wife Alice, had a family of six children, Bruce, Eric, Norman, Claude, Thelma and Jean. Thelma was raised by George and Eliza Knight at 'Avondale'. The first cottage, which was built by Arthur Knight around 1895, is still standing today, and has been restored by the MacKay family.

Two wagon tracks passed through 'Oakleigh' and served as main roads in those days. One went through the middle of 'Oakleigh' to the Oxley Highway and the second went via Minnedah Road through to 'Gowang' in the south west direction. A six stand woolshed was built in 1904 and was driven by a steam engine. The 'Oakleigh' shed was the only shearing shed on Belar Creek and was the central point for shearing many of the sheep from the neighbouring district. The sheep were then driven up to 'Tannanbar' to be 'swim dipped'. The steam engine was replaced by a petrol driven IXL motor and 240 volt power was connected to the shed in 1961. New electric shearing was installed early in 1963, replacing the old original Wolsley overhead gear. The original Koerstz wool press was replaced by a Mac Lodge Hydraulic Press in 1979 and new timber yards of sleepers and slabs were built between 1966 and 1980. With the advent of the wide-comb in the early 1980s, four shearers averaged 600 merinos per day during the 1986 shearing at 'Oakleigh'. The second, and present, house was built in 1916 by Sylvenus Blackburn.

Arthur Knight sold 'Oakleigh' to Tom Raine and Herbert H. Manning in 1924, and Jim Raine managed the property for £6/10/0 a week. Jim married in 1926, and he and his wife, Joan, had 2 sons – Bill and Ross. He planted the pine trees around the house in 1927 and built the hayshed in 1929. 'Oakleigh' in those days was mostly green timber, mainly White Box, Pine and Iron Bark. It was nearly all ring-barked and sucker bashed between 1924 and 1930. Alan Taylor then share farmed, growing mainly wheat. Water from the creek to the main house was engineered by Joan Raine's family, Elliot Bros., Sydney in 1927 and a septic system was installed that same year by Roy Cooper. Ted Lumley and Jimmy Raine put in ramps on the Oxley Highway and Belar Creek boundaries in 1930. These same ramps were pulled out to make way for more traffic in 1955.'

The Knight family were pioneers of Belar Creek. The committee established to progress the construction of the Warkton School of Arts in 1905 consisted of John Knight Snr., George Knight, Arthur Knight and Alf Knight. Arthur Knight purchased the property 'Echo' in about 1920. Echo sits at the watershed of Belar Creek and Timor Creek. He held this until 1946 when he sold it to his son Bruce.

Tom Raine, who purchased Oakleigh in 1924, was related to the Sydney real estate firm Raine and Horne. The family also had connections to the owners of the Lysaght galvanising firm. The homestead is reputed to have had one of the first reticulated water supplies in the district and one of the first flush toilets.

Themes:	<b>National theme</b> 5. Working		<b>State theme</b> Labour	Loc	al theme
	3. Economy		Pastoralism		
Designer:	Various				
Builder:	Sylvenus Blackburn				
Year started:	1895	Year completed:			Circa: No

Item name:	Oakleigh	
Location:	608 Warkton Road Warkton 2357	Warrumbungle
	<ul> <li>Oakleigh consists of two groups of buildings arranged on a north-facing slope that leads down these are as follows:</li> <li>Homestead, located near the road, consisting of an Interwar period vernacular style weather lined homestead with prominent south facing gable and multiple gables facing east. This how the earliest flush toilets installed in the district.</li> <li>Two detached buildings close to the homestead, including a laundry.</li> <li>Various remnant employee accommodation structures.</li> <li>Woolshed group located closer to the creek, consisting of a timber framed woolshed with a rotary sheep drench, - Hayshed and machinery sheds.</li> <li>Original 1895 residence and detached kitchen. These buildings are timber framed and clada and battens. Internal walls are lined with old magazines and newspapers.</li> </ul>	erboard clad & timber use contains one of related yards and
Physical condition level		
Physical condition	: Buildings are generally well maintained. The original residence is deteriorating dramatically stabilisation. The site has been in continuous use and occupation since the 1890s. Areas aro buildings are considered to have high to moderate archaeological potential.	
Archaeologica potential level	1	
	: Shearing shed converted from six stand to four stand shed and electric shearing machinery i Bullnose verandah on homestead replaced – circa 2000 New kitchen installed in homestead - 2006	
	The ongoing management of the buildings should focus on maintenance of the existing fabric weatherproof and free of destructive pests. Replacement of building fabric, if required, shoul with elements of matching materials and profiles.	
Management:	Management category Management name	
Further comments:		
Criteria a): [Historical significance]	Oakleigh has direct associations with the early settlement of the Belar Creek district. The pro- demonstrates the phases of development of pastoral properties in the 20th century associated fortunes of the wool industry. It has a moderate level of local historical significance.	
Criteria b): [Historical association significance]	Oakleigh has direct associations with the Knight family who were early settlers of the Belar also has direct associations with Sydney real estate family the Raines. It is considered to hav of local historical association significance.	
Criteria c): [Aesthetic/ Technical significance]	Sitting on the banks of Belar Creek Oakleigh consists of a coherent collection of early to mic pastoral structures. The buildings represent rural building styles of the period 1895 to 1930. woolshed are fine examples of early 20th century building styles and have a high level of loc significance.	The homestead and
Criteria d): [Social/Cultural significance]	Oakleigh is a recognised component of the Belar Creek/Warkton community and is consider moderate level of local social significance.	red to have a
Criteria e): [Research significance]	The buildings of Oakleigh are relatively unchanged. They are able to provide information or techniques over an extended period of time. The homestead also contains early domestic plu The buildings of Oakleigh are considered to have a high level of local technical/research signature.	mbing installations.

	Item name:	Oakleigh						
	Location:	608 Warkton Road	d Warkton 2357			Warru	mbungle	
l	Criteria f): [Rarity]	The Oakleigh group is a relatively intact collection of pastoral buildings and service structures. The place is considered to have a moderate local level of rarity.						
	Criteria g): [Representative]	The Oakleigh homestead group is representative of home station assemblages developed in the late 19th and early 20th centuries. It has a high level of local significance in this regard.						
1	ntactness/Integrity:	The Oakleigh homestead group has a relatively high level of integrity.						
	References:	Carmichael, D.	. 1	<b>Title</b> Timor Valley			<b>Year</b> 1991	
	Studies:	Warkton Bi-center Author Ray Christison Peter Duggan	Title Coonaba	Warkton: The Growt rabran Shire (former) He bungle Shire Community	ritage Study	<b>Number</b> dy	1988 <b>Year</b> 2006 2018	
	Parcels:	Parcel code	<b>Lot number</b> 150	Section number	<b>Plan code</b> DP	<b>Plan number</b> 1020402		
	Latitude:	-31.384797			Longitude:	149.191536		
	Location validity:				Spatial accuracy:			
	Map name:	Coonabarabran			Map scale:			
	AMG zone:	8735-S		Easting: 83		Northing: 246		
	Listing:	Name		<b>Title</b> Heritage study		Number	ListingDate	
	Data entry:	Data first entered:	30/10/2007	Data updated:	27/10/2018	Statu	s: Completed	

Page 4 of 12

SHI number 1391186 Study number

### Item name: Oakleigh

Location: 608 Warkton Road Warkton 2357

Warrumbungle

#### Image:



Caption:	Oakleigh homestead, looking north
Copy right:	Warrumbungle Shire Council
Image by:	Peter Duggan
Image date:	23/01/2018
Image number:	
Image url:	http://www.environment.nsw.gov.au/maritimeheritageapp/resources/Heritage/shi/WebAP
	P/3459190739d7b064ec69a4e17484a2dae03.JPG
Thumbnail url:	http://www.environment.nsw.gov.au/maritimeheritageapp/resources/Heritage/shi/WebAP P/Thumb_test3459190739d7b064ec69a4e17484a2dae03.JPG

SHI number 1391186 Study number

### Item name: Oakleigh

Location: 608 Warkton Road Warkton 2357

Warrumbungle



Caption:	Oakleigh, former workers quarters, looking north east		
Copy right:	Warrumbungle Shire Council		
Image by:	Peter Duggan		
Image date:	24/01/2018		
Image number:			
Image url:	http://www.environment.nsw.gov.au/maritimeheritageapp/resources/Heritage/shi/WebAP		
	P/345b04a436da63d4b2a9cedda6fe7bf16a1.JPG		
Thumbnail url:	http://www.environment.nsw.gov.au/maritimeheritageapp/resources/Heritage/shi/WebAP		
	P/Thumb_test345b04a436da63d4b2a9cedda6fe7bf16a1.JPG		

SHI number 1391186 Study number

### Item name: Oakleigh

Location: 608 Warkton Road Warkton 2357

Warrumbungle



Oakleigh woolshed, interior
Warrumbungle Shire Council
Peter Duggan
24/01/2018
http://www.environment.nsw.gov.au/maritimeheritageapp/resources/Heritage/shi/WebAP
P/3454bc51882a5ca4658875f71e666674addb.JPG
http://www.environment.nsw.gov.au/maritimeheritageapp/resources/Heritage/shi/WebAP

e66674addb.JPG .au/maritimeheritageapp/resources/Heritage/shi/WebAP P/Thumb\_test3454bc51882a5ca4658875f71e66674addb.JPG

SHI number 1391186 Study number

### Item name: Oakleigh

Location: 608 Warkton Road Warkton 2357

Warrumbungle



Caption:	Oakleigh woolshed, looking north east			
Copy right:	Warrumbungle Shire Council			
Image by:	Peter Duggan			
Image date:	24/01/2018			
Image number:				
Image url:	http://www.environment.nsw.gov.au/maritimeheritageapp/resources/Heritage/shi/WebAP			
	P/345a03c0667393d45618ddc1ecc7490d357.JPG			
Thumbnail url:				
	P/Thumb_test345a03c0667393d45618ddc1ecc7490d357.JPG			

SHI number 1391186 Study number

### Item name: Oakleigh

Location: 608 Warkton Road Warkton 2357

Warrumbungle



Caption:	Oakleigh, 1895 cottage
Copy right:	Warrumbungle Shire Council
Image by:	Peter Duggan
Image date:	24/01/2018
Image number:	
Image url:	http://www.environment.nsw.gov.au/maritimeheritageapp/resources/Heritage/shi/WebAP
	P/3455dfb845fd335403e89f86888b2ef8754.JPG
Thumbnail url:	http://www.environment.nsw.gov.au/maritimeheritageapp/resources/Heritage/shi/WebAP
	P/Thumb_test3455dfb845fd335403e89f86888b2ef8754.JPG

SHI number 1391186 Study number

#### Item name: Oakleigh

Location: 608 Warkton Road Warkton 2357

Warrumbungle



Caption: Oakleigh homestead viewed from the garden. This building was constructed in 1916, c.2006 Copy right: Warrumbungle Shire Council Image by: Ray Christison Image date: Image number: Image url: http://www.environment.nsw.gov.au/maritimeheritageapp/resources/Heritage/shi/139/139 1186b1.JPG Thumbnail url: http://www.environment.nsw.gov.au/maritimeheritageapp/resources/Heritage/shi/139/t\_13 91186b1.JPG

SHI number 1391186 Study number

### Item name: Oakleigh

Location: 608 Warkton Road Warkton 2357

Warrumbungle



Caption:	Oakleigh woolshed, looking west, c.2006
Copy right:	Warrumbungle Shire Council
Image by:	Ray Christison
Image date:	
Image number:	
Image url:	http://www.environment.nsw.gov.au/maritimeheritageapp/resources/Heritage/shi/139/139 1186b14.JPG
Thumbnail url:	http://www.environment.nsw.gov.au/maritimeheritageapp/resources/Heritage/shi/139/t_13 91186b14.JPG
Image	

SHI number 1391186 Study number

### Item name: Oakleigh

Location: 608 Warkton Road Warkton 2357

Warrumbungle



Caption:	Laundry at the rear of Oakleigh homestead, c.2006
Copy right:	Warrumbungle Shire Council
Image by:	Ray Christison
Image date:	
Image number:	
Image url:	http://www.environment.nsw.gov.au/maritimeheritageapp/resources/Heritage/shi/139/139 1186b2.JPG
Thumbnail url:	http://www.environment.nsw.gov.au/maritimeheritageapp/resources/Heritage/shi/139/t_13 91186b2.JPG

SHI number 1390099 Study number Heritage Day 2

Warrumbungle

#### Item name: Oban Homestead

Location: 94 Oban Road Coolah 2843

Address:	94 Oban Road		Planning:	Northern
Suburb/nearest town:	Coolah 2843			
Local govt area: State: Other/former names:	U		Parish: County:	
Area/group/complex:			Group	ID:
Aboriginal area:	Gamilaroi			
Curtilage/boundary:				
Item type:	Built	Group: Farming and Grazing	Category: Home	estead Complex
Owner:				
Admin codes:		Code 2:	Code 3:	
Current use:	Residence			
Former uses:	Residence			
Assessed significance:	Local	orsed significance:		
<ul> <li>Statement of The homestead dates back to some illustrious pastoralists of the district including William Law significance: McMasters, with breeding and production of merinos an important pastoral pursuit. The homes exceptional Victorian residence constructed of dimensioned stone and set high on a sloping blo facing the township of Coolah. The varied plan of the house reflects the many periods of occup</li> </ul>				estead is an lock of ground

SHI number 1390099 Study number Heritage Day 2

#### Item name: Oban Homestead

Location: 94 Oban Road Coolah 2843

Warrumbungle

Historical notes Tens years into the 20th century Oban Homestead was the centre of a pastoral station comprising over 20,000 acres mainly of rich river flats. Today due to soldier settlement and closer settlement acquisitions the area has been reduced drastically to a homestead lot of 424 acres. However the Pastoralist Review of 15th June, 1910 stated:

<sup>6</sup>Oban, the property of Duncan McMaster, is one of the most picturesque estates which are to be found in various parts of New South Wales. It is situated close to the township of Coolah, and fifty miles from the Gulgong Railway line, and about twenty miles from the terminus of the Gulgong-Dunedoo line which is now in the course of construction. Originally taken up as a cattle station by the explorer William Lawson, it was held by the Lawson family until 1890, when Mr. Duncan McMaster, an uncle of the present proprietor, purchased the property. At the time of the sale the estate comprised 10,000 acres but Mr. McMaster purchased an additional area of 13,000 acres adjoining the old property and Oban now consists of 23,000 acres and is devoted to sheep raising.

The flock consists of 25,000 Merinos. In addition to the sheep there is a small herd of pure-bred Ayrshire cattle. These are bred from the Morton and Fraser strain of Greystanes. A good type of draught horse is also bred on Oban for the station work.

The homestead is a very fine building, and parts of it dates back to the time of the original owner, Mr. Lawson. The gardens and orchard are quite a feature of the place, and were designed by Mr. McMaster. A splendid supply of water is maintained for these, and is obtained from elevated tanks into which the water has been pumped from an adjoining well with the capacity of 10,000 gallons.

The woolshed is located about six miles from the homestead. It is constructed of wood and iron, and has been largely added to and improved by Mr. McMaster. It contains fourteen Wolseley shearing machines, driven by a 4 h.p. steam engine.'

About 1910, Duncan McMaster sold Oban Station to Philip Henry Morton of the Shoalhaven district. Mr. Morton subdivided part of the property and in October, 1912, offered for sale two magnificent lots of 440 acre each in the heart of the estate. They were within a mile of the rising town of Coolah and one mile from the butter factory. As far as can be ascertained this was the same butter factory on 'Holmdale' property, which from 1918 to 1920 was a dairy and cheese factory operated by Mr. T. A. Wright.

In 1917, the Government acquired from Mr. Morton, the best of 8,800 acres of the Oban Estate for closer settlement. The annual report of the Lands Department for the year 1919, stated that the Oban settlement has been subdivided into 41 blocks varied from 135 to 640 acres, Of the remaining 16 blocks a number had been reserved for local returned soldiers. Oban was the first property acquired by the Government for soldier settlers, the price being paid being eight pounds, two shillings and sixpence per acre. The lots set aside for local returned soldiers were soon taken up as were the remaining lots by other returned men. The first allottees worked on a co-operative basis, under the supervision of the Settlement Manager E.J. Gallagher, employed by the Lands Department. These settlers served a probationary period of 6 months, receiving two guineas a week. Having proved their adaptability they were advanced 500 pounds free of interest, or were given stock.

In 1917 there were 40 returned soldiers on the blocks, most of whom had returned from the continuing war with injuries. After a few years the majority of them surrendered their blocks through failure to make a success of the enterprise. The original blocks were too small and the area had suffered successive dry seasons.

By 1923, the Government recognised that the Oban Settlement had been a failure and asked for the redesign of the settlement subdivision. The number of blocks was decreased from 41 to 19 with the areas increased to between 400 and 600 acres. Most of these blocks also proved too small and today about 9 separate properties cover the whole of the original Oban Estate.

After the Settlement Manager, Mr. E.J. Gallagher vacated the Oban Homestead, successive owners of the homestead block were, in 1923, Leonard Lisle Wilson;1928, John Oswald McAlister; 1929, Malcolm Elder; 1939, Charles Vivian Attwood; 1951, William Leslie and Florence Mary Greenhalgh; 1966, Reginald Joffre

SHI number 1390099 Study number Heritage Day 2

#### Item name: Oban Homestead

Location:	94 Oban Road Coolah 2843		Warrumbungle			
	Greenhalgh and 1970, Mark Powell.					
Themes:	National theme 9. Phases of Life	State theme Persons	Local theme			
	3. Economy	Pastoralism	Pastoral Homestead			
	4. Settlement	Land tenure				
Designer:						
Builder:						
Year started:	Year completed:		Circa: No			
Physical description:	Oban homestead is a beautiful Victorian residence set high on a sloping block of ground facing the township of Coolah.					
An interesting group of buildings where many different structures are joined into one homestead. The stone house at the front is in dimensioned stone work, a return at one side, another stone building at the back, two timber framed spaces, and beyond that the stone working cottage, now garage, at the rear. The front stone h section is symmetrical, with a central front door and fanlight over. To each side a pair of French doors with fanlights above. Five steps lead down to the garden. The verandah roof is supported on timber posts with a either side of the entry steps. The posts appear to have been renewed. The building has a number of original stone chimneys. The roof is hipped with vented gablets and finished						
	<ul><li>finials and has been recently reclad in corrugated steel. The roof visibly reflects the many additions made homestead over the years.</li><li>At the rear of the homestead is a small, stone random rubble building, which has been opened at one end a garage. It has a hipped roof which is clad in corrugated iron. It has dimensioned stones at the openings windows and doors. Between this building and the house is a new swimming pool.</li></ul>					
	At the rear of the house and joined to it via a verandah is the former meat processing room. This is timber and clad in weatherboards. Close by that is an outside toilet, also timber framed and clad in weatherboard					
Physical condition level:	The homestead is set in a wide and expan eucalyptus trees.	sive garden which inclu	des some very old advanced pepper and			
Physical condition: Archaeological potential level:	Good					
Archaeological						
potential Detail:						
Modification dates: many additions and alterations with each successive owner, demonstrates many different periods of A recent addition was completed c.2015.						
management:	- Continue to maintain building in good or - The curtilage or setting of this site that th landscaped garden around it.		n as being the homestead as described and the			
Management:	Management category	Management n	ame			

**Further comments:** 

SHI number 1390099 Study number Heritage Day 2

Warrumbungle

#### Item name: Oban Homestead

Location: 94 Oban Road Coolah 2843

Criteria a): [Historical significance]	Oban has direct associations with the early settlement of the Coonabarabran district. The property also demonstrates the phases of development of pastoral properties associated with changes in land tenure and the prosperity of the wool industry. It has a high level of local historical significance
,	Oban has direct associations with William Lawson and Duncan McMaster, and with the soldier settlement scheme, which was established after the first World War. The settlement manager resided in the homestead until 1923.
,	Overlooking the town of Coolah, Oban is a relatively intact pastoral homestead. It demonstrates the evolution of a pastoral property following each successive owners.
Criteria d): [Social/Cultural significance]	
Criteria e): [Research significance]	
Criteria f): [Rarity]	
Criteria g): [Representative]	Oban is representative of homestead complexes of the late Nineteenth to early Twentieth Century.

#### Intactness/Integrity:

References:	Author Roy Cameron		<b>Title</b> Oban Homestead			<b>Year</b> 2004
Studies:	Author Hickson & Camer Peter Duggan		t <b>le</b> olah Shire Community Based I arrumbungle Shire Community	• ·	<b>Number</b> Heritage Day 2 dy	<b>Year</b> 2 2004 2018
Parcels:	Parcel code	Lot number 2	er Section number	<b>Plan code</b> DP	<b>Plan number</b> 1131052	
Latitude: Location validity: Map name:	-31.835286			Longitude: Spatial accuracy: Map scale:	149.717794	
AMG zone:			Easting:		Northing:	
Listing:	Name		<b>Title</b> Heritage study		Number	ListingDate 08/09/2005
Data entry:	Data first entered:	19/10/200	4 Data updated:	12/10/2018	Status	: Completed

This report was produced using the State Heritage Inventory application provided by the Heritage Division, Office of Environment and Heritage

SHI number 1390099 Study number Heritage Day 2

#### Item name: Oban Homestead

Location: 94 Oban Road Coolah 2843

Warrumbungle

#### Image:



Caption:The front view of Oban HomesteadCopy right:B.J. HicksonImage by:B.J. HicksonImage date:20/09/2004Image unl:http://www.environment.nsw.gov.au/maritimeheritageapp/resources/Heritage/shi/139/139<br/>0099b1.jpgThumbnail url:http://www.environment.nsw.gov.au/maritimeheritageapp/resources/Heritage/shi/139/t\_13<br/>90099b1.jpg



SHI number 1390099 Study number Heritage Day 2

Page 6 of 7

#### Item name: Oban Homestead

Location: 94 Oban Road Coolah 2843

Warrumbungle

Caption:	Side view of the Oban Homestead complex.		
Copy right:	B.J. Hickson		
Image by:	B.J. Hickson		
Image date:	20/09/2004		
Image number:			
Image url:	http://www.environment.nsw.gov.au/maritimeheritageapp/resources/Heritage/shi/139/139		
	0099b2.jpg		
Thumbnail url:	http://www.environment.nsw.gov.au/maritimeheritageapp/resources/Heritage/shi/139/t_13 90099b2.jpg		

Image:



<b>Caption:</b>	Oban Homestead
Copy right:	Warrumbungle Shire Council
Image by:	Peter Duggan
Image date:	10/01/2018
Image number:	
Image url:	http://www.environment.nsw.gov.au/maritimeheritageapp/resources/Heritage/shi/WebAP P/345a4ac69a84f464133a04e11a92d42fd5b.JPG
Thumbnail url:	http://www.environment.nsw.gov.au/maritimeheritageapp/resources/Heritage/shi/WebAP P/Thumb_test345a4ac69a84f464133a04e11a92d42fd5b.JPG

SHI number 1390099 Study number Heritage Day 2

#### Item name: Oban Homestead

Location: 94 Oban Road Coolah 2843

Warrumbungle



Caption:	Oban Homestead
Copy right:	Warrumbungle Shire Council
Image by:	Peter Duggan
Image date:	10/01/2018
Image number:	
Image url:	http://www.environment.nsw.gov.au/maritimeheritageapp/resources/Heritage/shi/WebAP
Thumbnail url:	P/34552364b366d034281991365747fe2894b.JPG http://www.environment.nsw.gov.au/maritimeheritageapp/resources/Heritage/shi/WebAP P/Thumb_test34552364b366d034281991365747fe2894b.JPG

### Item name: Oxley Crossing Monument

Locati	ion:					Warrumbungle
Add	lress:				Planning:	Northern
Suburb/nearest t	town:	Rocky Glen 2357				
-		Warrumbungle				Manum
S Other/former na	State:	NSW			County:	White
					C	ID
Area/group/com	-	~ ~ .			Group	ID:
Aboriginal	area:	Gamilaroi				
Curtilage/bound	dary:					
Item	type:	Built	Group:	Monuments and Memorials	Category: Monu	ments
Ov	wner:					
Admin c	odes:		Code 2:		Code 3:	
Current	t use:	Roadside picnic area				
Former	uses:	Road reserve				
Assessed signific	ance:	Local Endorsed significance:				
		The Oxley Crossing monument marks the place at which John Oxley and his party crossed the route of the present Oxley Highway on 25 August 1818. It is also representative of the route taken by Oxley and Evans. It is considered to have a moderate level of historical and historical association significance.				
		The site is located on a pleasant stretch of Yaminbah Creek adjacent to the Oxley Highway. The surrounding landscape is relatively undisturbed and is considered to have a moderate level of local aesthetic significance. The monument has a high level of integrity.				

SHI number 1391187 Study number

#### Item name: Oxley Crossing Monument

#### Location:

Warrumbungle

Historical notes The first European engagement with the present Warrumbungle Shire occurred in 1818 with Oxley and Evans' of provenance: exploratory journey from the Macquarie River to Port Macquarie. They entered the shire from the west at Mount Bullaway (named Mount Exmouth by Oxley) on 8 August 1818 (Whitehead. 2004. p.170) From Mount Bullaway Oxley observed the Warrumbungle range that he named Arbuthnot's Range. He also described the area covered by the current Pilliga Scrub (Whitehead, 2004. p.175). Oxley's group had a very difficult passage through the Goorianawa Valley and the area around Bugaldie in a very wet year. Their horses struggled and sank in the soft, sandy soils of the Pilliga. As they passed through the Pilliga to the north of the Warrumbungles the party travelled via Black Mountain, Goorianawa, Ulindi, Bugaldie Creek, Yearinan Creek, Dandry Creek, Yaminbah Creek, Borah Creek, Rocky Glen and Garrawilla. John Whitehead has identified various campsite locations used by Oxley and Evans' party. (Whitehead, 2004. pp.170-236) The group crossed the route of the current Oxley Highway between Coonabarabran and Rocky Glen on 25 August 1818. Oxley's account of the day's travel is as follows: We experienced fewer difficulties than any other day since we had entered this desert, and accomplished between nine and ten miles, at the end of which we entered a small valley of good forest ground with tolerable grass; though early in the day, the horses needed refreshment too much not to induce me to stop here for the remainder of it; as we could not at the utmost have gone above five miles further. This valley, and the appearance of forest hills to the southward, gave us strong hopes that by continuing our present course for a day or two longer we could get into a better line of country, and be enabled to resume our easterly course. (Whitehead, 2004, p.215) It was on this day's travel that Oxley gained his first glimpse of the Liverpool Plains. (Whitehead, 2004. p.217) A roadside rest area was developed on the bank of Yaminbah Creek near the site of Oxley's crossing of the route of the highway. In recognition of Oxley's journey of exploration the Coonabarabran District Historical Society proposed the erection of a monument in this site. A request for permission to erect the monument was sent to the Divisional Engineer of the Department of Main Roads in December 1982. Approval was granted, with the Department of Main Roads indicating that the roadside rest area had been sited to indicate the place at which Oxley crossed the alignment of the current highway. ((Coonabarabran DPS Local & Family History Society) The Coonabarabran District Historical Society and Coonabarabran Shire Council erected a monument at this spot in 1984. It was officially unveiled on 14 April that year. (Whitehead, 2004. p.218) Themes: National theme State theme Local theme 3. Economy Exploration Designer: John Whitehead and Coonabarabran District Historical Society

Builder: Mr Mario Rovere and Coonabarabran Shire Council workers

Year started: 1984

Year completed:

Circa: No

SHI number 1391187 Study number

Item name:	Oxley Crossing Monument	
Location:		Warrumbungle
nysical description		erve on the northern side of the Oxley Highway adjacent to the Oxley nic shelters and barbecues have been constructed in the rest area which is Creek.
	The monument is described in Coona	abarabran DPS Local & Family Historical Society files as follows:
	layer of black magnetic rocks from E	on east face, upstanding on a platform of Pilliga sandstone rocks topped by Black Mt., the rocks all cemented together. The magnetic rocks of Black Mt y's compass to deviate from correct NS reading.
	indicates that the monument was unv Don Goodsir, President of the Coona	one in the centre of the monument holds two plaques. The smaller plaque veiled by Councillor John Knight, President of the Coonabarabran Shire, abarabran District Historical Society and Shire Engineer, John Whitehead, e larger plaque contains a brief account of Oxley's journey through the are
Physical condition level		
Physical condition	: The monument has been vandalised l	but is in reasonable condition.
Archaeologica potential level		chaeological potential.
Archaeologica potential Detail Modification dates:		uding defacing of the plaques.
Recommended management:	Continue to maintain the place in good	od order.
Management:	Management category	Management name
urther comments:		
Criteria a): [Historical significance]		the place at which John Oxley and his party crossed the route of the st 1818. It is considered to have a moderate level of state historical
Criteria b): [Historical association significance]	The monument and its location have a moderate level of state historical asso	associations with the journey of John Oxley and Surveyor Evans. It has a ociation significance.
Criteria c): [Aesthetic/ Technical significance]	by the construction of reinforced cond	ch of Yaminbah Creek adjacent to the Oxley Highway. It has been marred acrete picnic shelters and ongoing vandalism. The surrounding landscape is red to have a moderate level of local aesthetic significance.
Criteria d): [Social/Cultural	The monument site is considered to h	have little social significance

Page 3 of 7

SHI number 1391187 Study number

l	Item name:	Oxley Crossing	Monument				
	Location:					Warrur	nbungle
Ì	Criteria e): [Research significance]	The site is conside	ered to have little	technical/research signifi	cance.		
	Criteria f): [Rarity]	The site marks pa	art of the route tak	en by Oxley and Evans in	n 1818 and is consid	lered to have little rari	ty.
	Criteria g): [Representative]						
I	ntactness/Integrity:	The monument has	s a high level of in	ntegrity.			
	References:	Whitehead, J.	PS Local & Famil	Title Tracking & Mapping y I Oxley Crossing Men		me 2: The Macquarie	Year 2004 1987
	Studies:	<b>Author</b> Ray Christison Peter Duggan		arabran Shire (former) He bungle Shire Community		<b>Number</b> dy	<b>Year</b> 2006 2018
	Parcels:	Parcel code	Lot number	Section number	Plan code	Plan number	
	Latitude:	-31.132316			Longitude:	149.54396	
	Location validity:				Spatial accuracy:		
	Map name:	Mullaley			Map scale:	1:50 000	
	AMG zone:	8835-1&IV		Easting: 424		Northing: 528	
	Listing:	Name		<b>Title</b> Heritage study		Number	ListingDate
	Data entry:	Data first entered:	30/10/2007	Data updated:	08/10/2018	Status	s: Completed

SHI number 1391187 Study number

Item name: Oxley Crossing Monument

#### Location:

Warrumbungle

#### Image:




Caption:	Oxley Crossing monument near the roadside rest area on the bank of Yaminbah Creek, c.2006
Copy right:	Warrumbungle Shire Council
Image by:	Ray Christison
Image date:	
Image number:	
Image url:	http://www.environment.nsw.gov.au/maritimeheritageapp/resources/Heritage/shi/139/139 1187b1.JPG
Thumbnail url:	http://www.environment.nsw.gov.au/maritimeheritageapp/resources/Heritage/shi/139/t_13 91187b1.JPG

SHI number 1391187 Study number

Item name: Oxley Crossing Monument

Location:

Warrumbungle



Caption:	Oxley Crossing Monument, large plaque and map, c.2006
Copy right:	Warrumbungle Shire Council
Image by:	Ray Christison
Image date:	
Image number:	
Image url:	http://www.environment.nsw.gov.au/maritimeheritageapp/resources/Heritage/shi/139/139 1187b2.JPG
Thumbnail url:	http://www.environment.nsw.gov.au/maritimeheritageapp/resources/Heritage/shi/139/t_13 91187b2.JPG
Image:	

SHI number 1391187 Study number

Item name: Oxley Crossing Monument

Location:

Warrumbungle



Caption:	Oxley Crossing Monument, small plaque, c.2006
Copy right:	Warrumbungle Shire Council
Image by:	Ray Christison
Image date:	
Image number:	
Image url:	http://www.environment.nsw.gov.au/maritimeheritageapp/resources/Heritage/shi/139/139 1187b3.JPG
Thumbnail url:	http://www.environment.nsw.gov.au/maritimeheritageapp/resources/Heritage/shi/139/t_13 91187b3.JPG